Exceptional Events in 2008

Thomas R. Ballou VDEQ Director, Air Data Analysis and Planning 804/698-4406 trballou@deq.virginia.gov March 10, 2009





Briefing Topics

- What Happened?
- Regulatory Requirements
- VDEQ's Submittal
 - Data Used
 - Examples



Wildfire? What Wildfire?



OH! Those wildfires...I thought the neighbors were trying out a new wood stove....

(Photo 6/14/08 NASA)




Wildfire Statistics

- Evans Road Fire (Hyde County, NC)
 - Started 6/1/08 from lightening strike
 - Pocosin Lakes National Wildlife Refuge, Hyde County, NC
 - Consumed more than 41,000 acres/64 square miles
 - Contained 9/08
- South 1 Fire (Suffolk, VA)
 - Started 6/9/08 from logging equipment fire
 - Great Dismal Swamp Wildlife Refuge, Suffolk, VA
 - Consumed more than 4,800 acres
 - Contained 8/08



Why all the smoke?

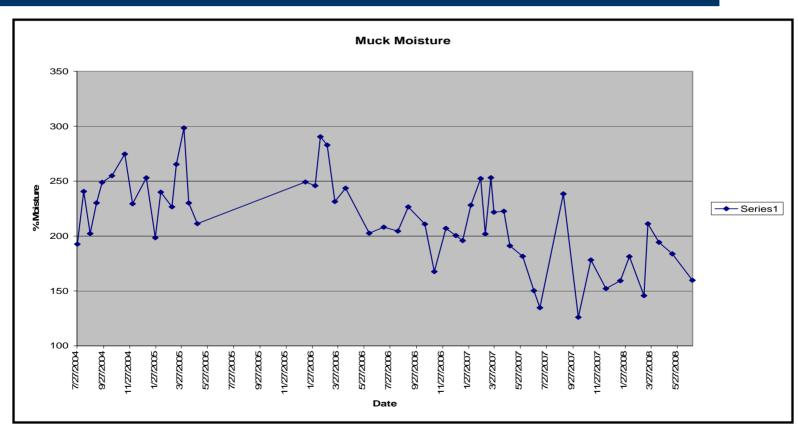
- Both areas are peat bogs: the ground was burning
- Both areas had a large amount of fuels available
 - Hurricane Isabel
 - Peat bogs were unusually dry due to drought
- Access



USFWS pic from Inciweb.org



How Dry is Dry?





Logging in Dismal Swamp (South 1 Area)





Evans Road Fire





South 1 Fire





Regulatory Requirements

- Data remains in AQS; Flagged to not be used in NAAQS compliance determinations
- 40 CFR 50: Exceptional Events Rule
 - Clear causal relationship between the measurement and the event
 - Event must be associated with a measured concentration in excess of normal historical fluctuations
 - Submission must show that there would have been no exceedance or violation <u>but for</u> the event.
- 30 day public comment
- Submittal deadline to EPA: March 12, 2009?



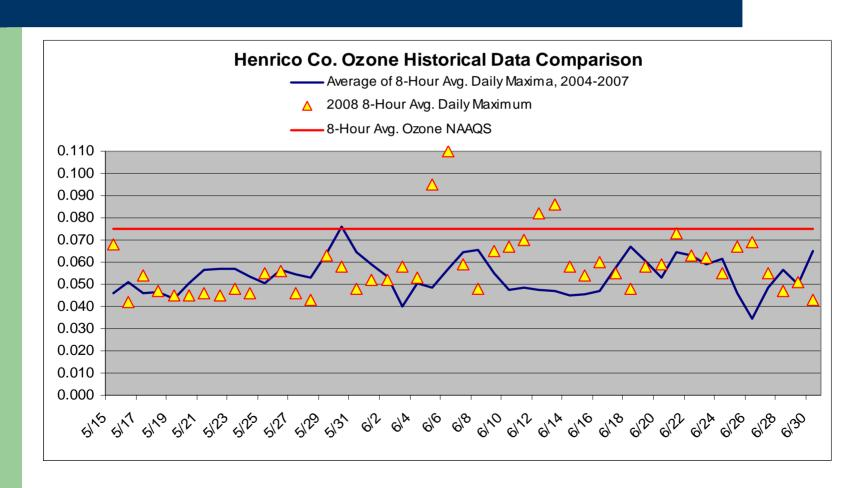
Supporting Data

- NASA Satellite Imagery
- AirNOW Maps
- Historical AQ Data
- Nearby Monitoring Data
- GASP AOD Imagery
- Weather Maps
- Airport Visual Surface
 Observations

- NWS Reports
- Traffic Cameras
- HYSPLIT Models
- SACC Reports
- Surface Wind Plots

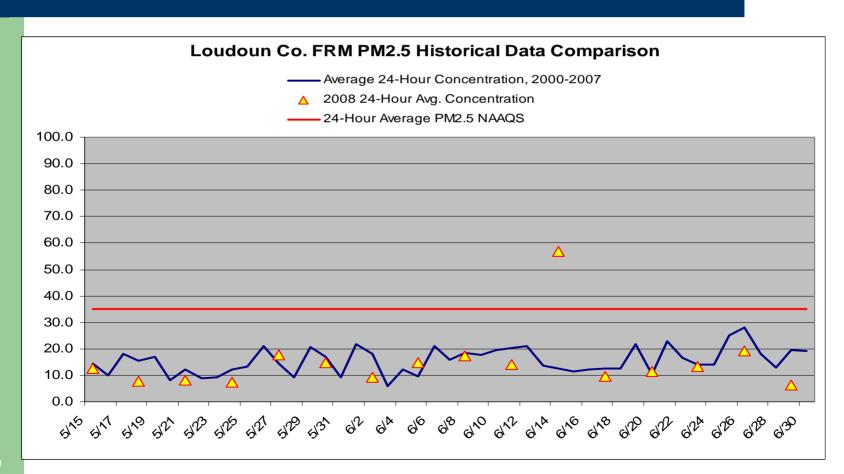


What was the effect on air quality? Henrico Ozone Monitor



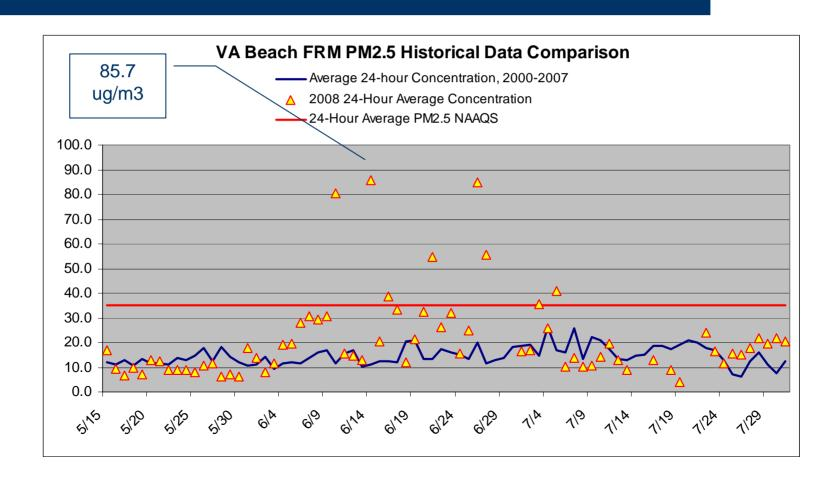


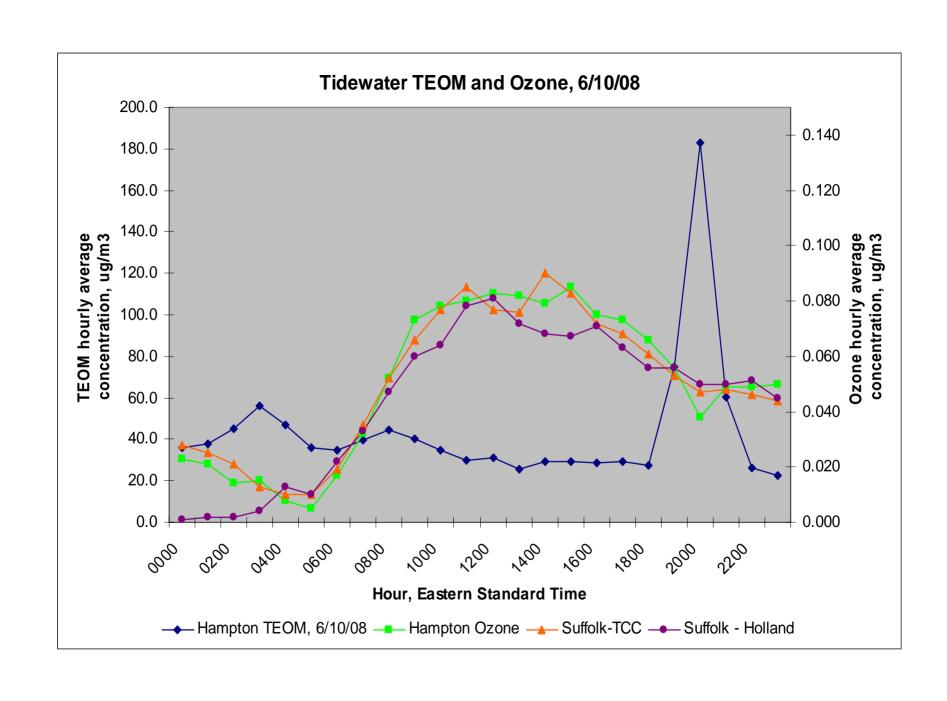
What was the effect on air quality? Loudoun PM2.5 Monitor

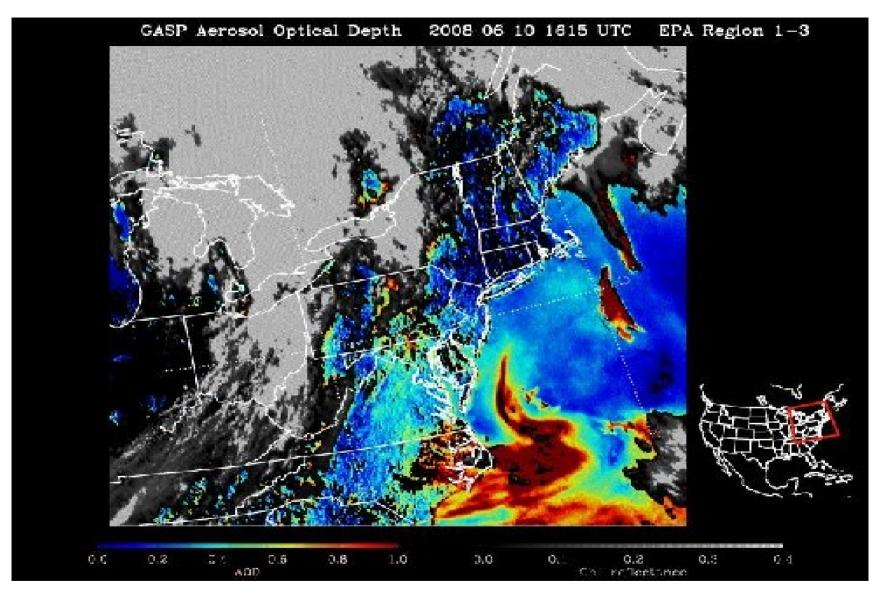




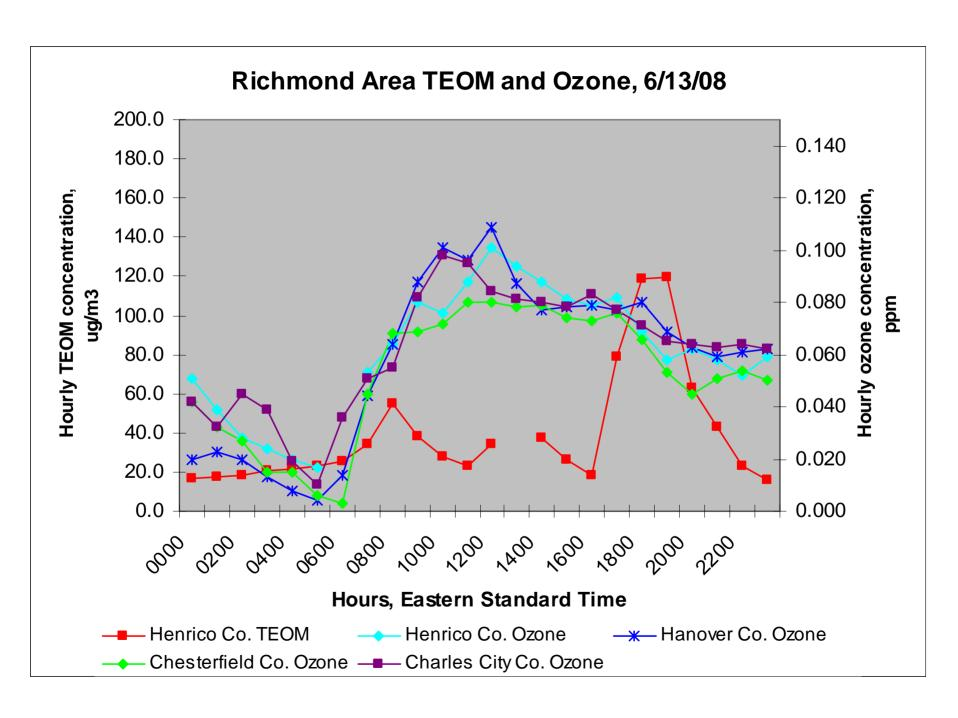
What was the effect on air quality? VA Beach PM2.5 Monitor



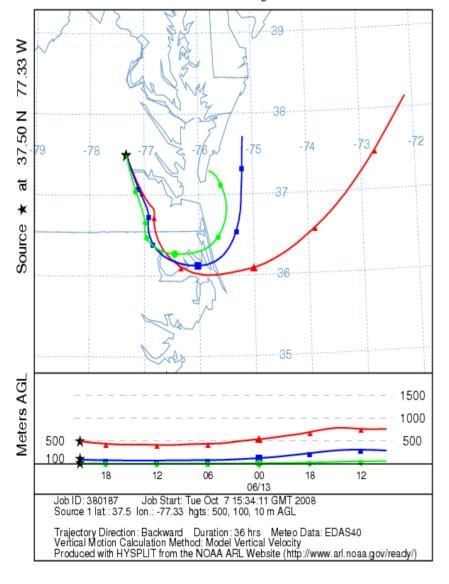




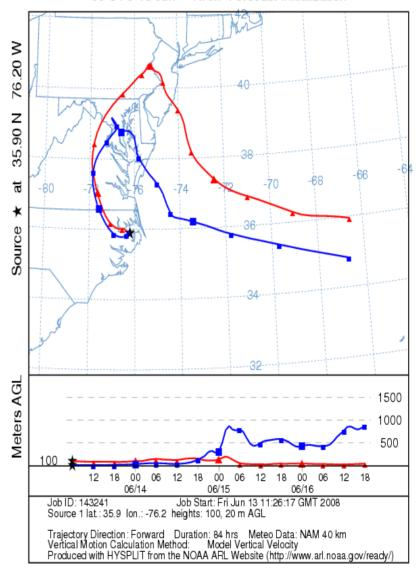
AOD= Aerosol Optical Depth (A Measure of Air Pollution) 6/10/08



NOAA HYSPLIT MODEL
Backward trajectories ending at 21 UTC 13 Jun 08
EDAS Meteorological Data



NOAA HYSPLIT MODEL Forward trajectories starting at 06 UTC 13 Jun 08 06 UTC 13 Jun NAM Forecast Initialization





James River Bridge (Newport News, VA) midday, 6/16/2008

Questions?

