

Winter Readiness:

Metropolitan Washington Council of Governments

Christopher J. Shorter, Director Department of Public Works







2018 SNOW PROGRAM

Internal Communications

Customer Service

- Snow.dc.gov(Public Interface)
- Snow Alert System



- Winter Preparedness Alert
- Revised Snow Team Directory

Snow Disposal

- 17 Potential Disposal Sites
- McMillan Reservoir and UMC

Quality Control

- Expanded Staffing Plan
- New Ice/Minor Event Monitoring Plan



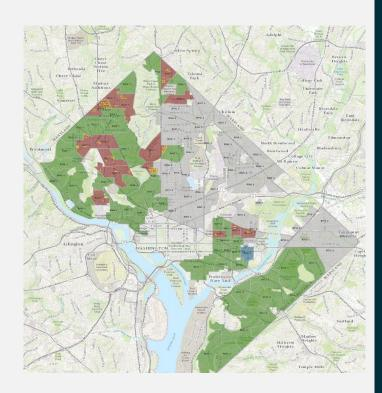
QUALITY ASSURANCE/QUALITY CONTROL (QA/QC)

Snow Rating Scale

Rating	Operational Map Colors
4- Icy/Snow Covered Impassable	Red
3- Snow or Slush Covered	Blue
2-Snow and/or Slush Covered with Wheel Tracks Exposed	Yellow
1- Clear (Wet or Dry)	Green

Ice Rating Scale

Rating	Operational Map Colors
3- Icy/Snow Covered Impassable	Red
2-Snow and/or Slush Covered with Wheel Tracks Exposed	Yellow
1- Clear (Wet or Dry)	Green



Sample QA/QC Map






NON-MOTORIZED TRAILS & BIKES LANES

SNOW COVERED BIKE LANES



- 50+ Miles of Bikes Lanes Citywide
- 10 Miles of Protected Lanes (Current)

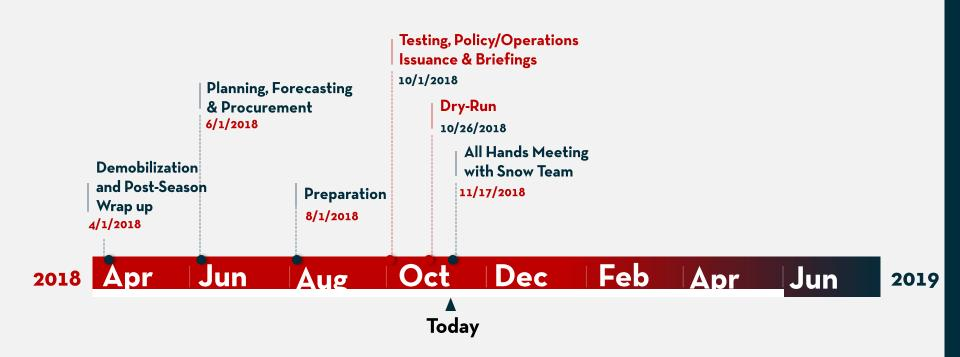
NEW EQUIPMENT

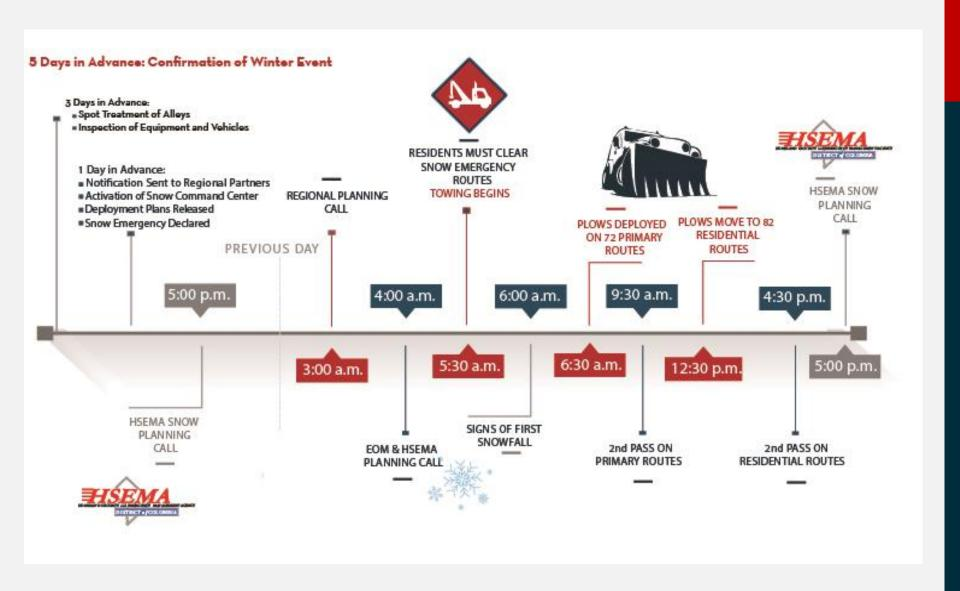


 10 Additional Miles of Protected Lanes Planned by 2024



Winter Readiness Timeline District Department of Public Works

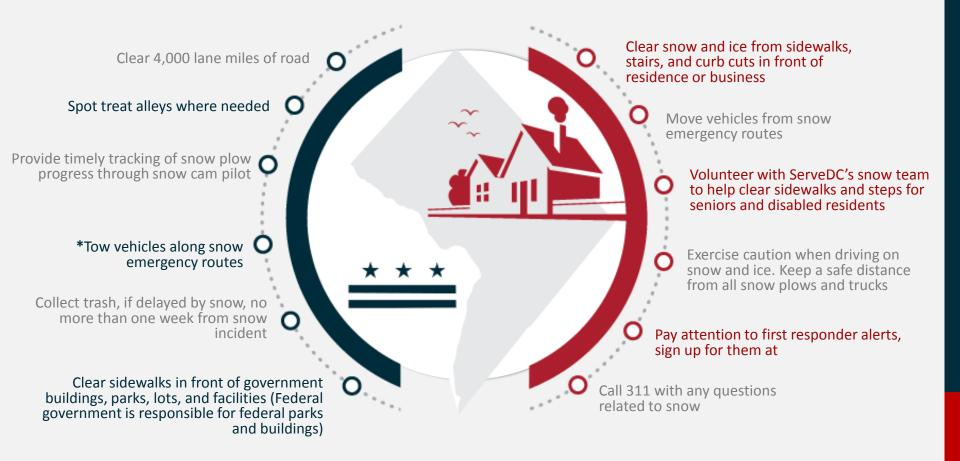








DC Government **DC Resident/Business**



*There is a \$100 Tow Fee, and a \$250 Snow Emergency Violation Ticket issued to all vehicles towed. If a vehicle is impounded there is a \$20 a day storage fee. Most vehicles are relocated to other residential streets instead of being impounded. Residents may call 311 to locate their towed car.









QUESTIONS AND COMMENTS

