LRTP/Air Quality Conformity Inputs: Due 2/12/2021

**TIP Inputs: Due 3/11/2022** 

# TECHNICAL INPUTS SOLICITATION: SUBMISSION GUIDE

For the constrained element of the Visualize 2045 Long-Range Transportation Plan (LRTP) update, the Transportation Improvement Program (TIP), and the Air Quality Conformity Analysis conducted for the LRTP and TIP.



National Capital Region
Transportation Planning Board



# VISUALIZE 2045 TECHNICAL INPUTS SOLICITATION Submission Guide for Implementing Agencies

Final

## About the TPB

The National Capital Region Transportation Planning Board (TPB) is the federally designated metropolitan planning organization (MPO) for metropolitan Washington. It is responsible for developing and carrying out a continuing, cooperative, and comprehensive transportation planning process in the metropolitan area. Members of the TPB include representatives of the transportation agencies of the states of Maryland and Virginia and the District of Columbia, 24 local governments, the Washington Metropolitan Washington Airports Authority, the Maryland and Virginia General Assemblies, and nonvoting members from the Metropolitan Washington Airports Authority and federal agencies. The TPB is staffed by the Department of Transportation Planning at the Metropolitan Washington Council of Governments (COG).

#### Credits

Editor: Andrew Austin

Contributing Editors: Stacy Cook, Eric Randall, Jane Posey, Sarah Bond

## **Accomodations Policy**

Alternative formats of this document are available upon request.

Visit\_www.mwcog.org/accommodations or call (202) 962-3300 or (202) 962-3213 (TDD).

# Title VI NONDISCRIMINATION Policy

The Metropolitan Washington Council of Governments (COG) fully complies with Title VI of the Civil Rights Act of 1964 and related statutes and regulations prohibiting discrimination in all programs and activities. For more information, to file a Title VI related complaint, or to obtain information in another language, visit www.mwcog.org/nondiscrimination or call (202) 962-3300.

El Consejo de Gobiernos del Área Metropolitana de Washington (COG) cumple con el Título VI de la Ley sobre los Derechos Civiles de 1964 y otras leyes y reglamentos en todos sus programas y actividades. Para obtener más información, someter un pleito relacionado al Título VI, u obtener información en otro idioma, visite www.mwcog.org/nondiscrimination o llame al (202) 962-3300.

Copyright © 2020 by the Metropolitan Washington Council of Governments



# Table of Contents

Introduction5
Requirements7
Project Inputs9
Plan and TIP Update Schedule 11
Responsible Agencies12
Regional and Federal Policies13
Regional Policy Framework and Priorities13
Strategies for our Future: Seven Aspirational Initiatives14
Shared Regional Goals and Priorities15
Federal Requirements and Policy Considerations16
Performance-Based Planning and Programming
Basic Submission Instructions for Conformity Inputs
Amendments to the Plan and TIP18
Resources and Maps20

# National Capital Region

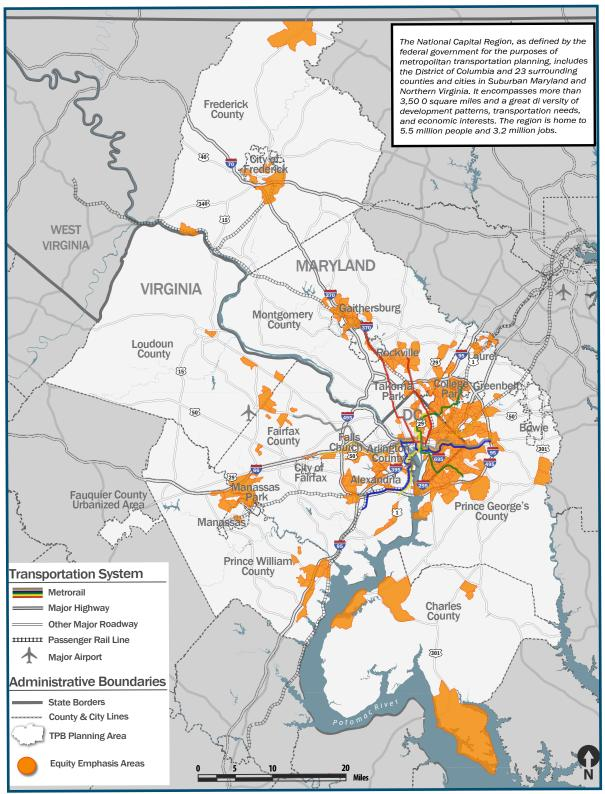


Figure 1: Map of National Capital Region



# Introduction

#### Purpose

This document provides an overview of the process used by TPB and its member agencies to solicit technical inputs for two federally required documents: the quadrennial long-range transportation plan (LRTP), called Visualize 2045, and the biennial transportation improvement program (TIP). When either of these documents are updated, the federal government requires the TPB to conduct an in-depth analysis to ensure projected emissions generated by users of the region's future transportation system will not exceed (or "conforms to") the air quality emissions budgets set forth in the region's air quality plans. This is known as air quality conformity. Based on the results of the analysis, a determination is made to confirm conformity.

## Technical Inputs Solicitation: Next Update

# Long-Range Transportation Plan (LRTP) update:

Visualize 2045 is the current federally required long-range transportation plan (LRTP) for the National Capital Region. The LRTP is updated every four years; the next plan is due in 2022. The TPB is initiating the LRTP 2022 update. This update offers the opportunity to submit new projects, programs, and policies for the constrained element of the LRTP through 2045.

The TPB approved Visualize 2045 on October 17, 2018 and approved an Amendment to Visualize 2045 on March 18 2020. Visualize 2045 includes both a 'Constrained Element' and an 'Aspirational Element.' TPB approved an amendment to this plan on March 18, 2020. The Constrained Element identifies the investments agencies expect to be able to afford between now and 2045, while the Aspirational Element identifies seven initiatives that the TPB has endorsed to address some of the biggest transportation challenges that the region is expected to face in the coming decades. These aspirational initiatives can be implemented by TPB's member agencies by submitting, in response to this solicitation, projects, programs and policies that align with the concepts put forth in the initiatives.

#### Transportation Improvement Program (TIP) Update

The Transportation Improvement Program, or TIP, is a federal obligation document which describes the planned schedule in the next four years for distributing federal, state and local funds for state and local transportation projects. The TIP represents an agency's intent to construct or implement specific projects in the short term and identifies the anticipated flow of federal funds and matching state, local, and other contributions. The TPB approved the FY 2021-2024 TIP on March 18, 2020. The TIP is updated every two years.

In conjunction with the 2022 Update to Visualize 2045, the TPB will update the TIP to cover the period between FY 2023-2026. Project and funding inputs for the new TIP will be due in March 2022. The TIP should include all transportation projects and programs that are currently active or under construction and that receive federal funding and non-federally funded projects that are of a scale to be considered "regionally significant." Please note that all projects that add or remove capacity or otherwise change the capacity of the region's roadway or transit systems must be included in the inputs to the air quality conformity analysis for the 2022 Update, which have a due date of February 12, 2021, prior to the TIP inputs deadline.

#### **Technical Inputs Due Dates**

The TPB invites member agencies to review and update the existing projects and programs and propose new ones to be included in the constrained element of Visualize 2045 and the TIP. The required analysis of this update will take about a year to complete. Therefore:

- The Technical Inputs for the LRTP and its air quality conformity analysis must be submitted by February 12, 2021 to ensure that the analyses can be completed and approved by June 2022.
- Financial inputs for the FY 2023-2026 TIP are due by 3/11/2022.

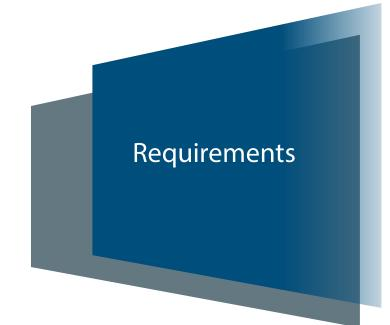
#### **REGIONALLY SIGNIFICANT PROJECT**

What is a 'regionally significant project?' In order to meet federal guidelines, the TPB defines it as:

1) Any project on a facility that is included in the coded regional network that adds or removes at least one continuous vehicular lane from one major road to the next, or adds a new access/egress location or capacity; or

2) Any transit project that adds or modifies fixed-guideway transit facilities (heavy rail, light rail, streetcar, bus rapid transit)





The updated Constrained Element of Visualize 2045 and the TIP will undergo two federally required analyses to ensure that 1) sufficient financial resources will be available to implement the projects, and 2) that it conforms to the region's air quality plans. To properly analyze the Constrained Element of The Visualize 2045 (2022 update), the TPB must know what regionally significant projects, programs, and policies agencies are planning to implement between now and 2045.

#### What's Required

This Technical Inputs Solicitation requires that agencies undertake the following as part of the Technical Inputs Solicitation:

• Step 1. Financial Plan and Fiscal Constraint Analysis: Submit updated projected revenues and estimated expenditures to expand, operate, and maintain the region's transportation system through 2045.

- Step 2. LRTP and Air Quality Conformity Analysis: Review and update existing projects, programs, and policies.
- Step 3. LRTP and Air Quality Conformity Analysis: Add new projects, programs, and policies.
- Step 4. Additional Inputs for Air Quality Conformity Analysis

#### Step 1. Submit Financial Plan Inputs

In this step, TPB member agencies are required to submit updated projected revenues and estimated expenditures. Federal metropolitan planning regulations require MPOs to develop a financial plan that demonstrates how the adopted LRTP could be implemented given revenues that are "reasonably expected to be available." "Financial constraint" or "fiscal constraint" is the analysis performed to demonstrate that the forecast revenues which are reasonably expected to be available through 2045 will cover the estimated costs of adequately maintaining, operating, and expanding the highway and transit system in the region through that same timeframe. This analysis will be included in the financial elements of the 2022 update to Visualize 2045.

As of Fall, 2020, an interim financial analysis is being prepared to provide a baseline of anticipated revenues and existing planned expenditures. That analysis is based on projects and programs in the adopted FY 2021-2024 Transportation Improvement Program (TIP), the 2020 amendment to the constrained element of the Visualize 2045 LRTP and the existing Air Quality Conformity Inputs table for both the LRTP and TIP. The inputs provided by the implementing agencies in response to this Technical Inputs Solicitation and for conformity should start from this baseline and adjust their revenues and expenditures to then enable TPB staff to determine financial constraint. The financial element will then be finalized as part of the Visualize 2045 LRTP when submitted for approval by the TPB.

# Step 2. Review and update existing projects, programs, and policies.

As part of the Technical Inputs Solicitation for Plan and Air Quality Conformity, agencies must review and update existing projects, programs, and policies in the most recently adopted constrained element of LRTP, which is the Visualize 2045, March 18, 2020 Amendment. Agencies must update all project information, including project costs.

# Step 3. Add new projects, programs, and policies.

As inputs to the Plan and Air Quality Conformity, agencies must submit any project, program, or policy not already in the plan that is deemed "regionally significant" as outlined below.

The following broad categories of inputs are anticipated as part of this Technical Inputs Solicitation:

- Capacity expansion projects
- Operations and maintenance programs
- Transit service and fare assumptions
- State of Good Repairs (see information on page 10 for more details on these)

For each submission, agencies must provide certain project details, including project descriptions, cost and revenue estimates, including tolls, in year of expenditure dollars, and completion dates. Agencies must also identify and describe what federal and regional policy considerations the investments address. Detailed instructions on how to conduct this activity can be found in Appendix A to this guide.

Note on tolling information:

Tolling and transit fare information are extracted from each agency and are needed to update the model. Toll revenue and fare projections are also used to inform the financial analysis for the plan.



#### **Technical Inputs Categories**

The Visualize 2045 update can include any kind of project or program. However, some projects and programs must be included. Per federal requirements, any project that adds roadway or transit capacity—and could therefore affect air quality—must be included, as must any project or program slated to receive federal funding. The LRTP must also identify the maintenance and operations programs and funding required to keep the system in a state of good repair. The inputs typically fall into one of the following categories:

#### **Roadway Projects**

- System Expansion: Increasing system capacity by building new transit lines, transit stations, or adding service to existing lines
- System Preservation/State of Good Repair: Major rehabilitation or complete replacement of aging roadways, bridges, technology and communications systems, and other infrastructure as it nears the end of it's useful lifespan
- Study: Any project that does not have funding identified for right-of-way acquisition or construction. The study may include multiple design alternatives. Funding in the TIP is permitted for project planning or preliminary engineering only

## **Transit Projects**

- System Expansion: Increasing system capacity by building new transit lines or adding service to existing lines
- System Preservation/State of Good Repair: Major rehabilitation or complete replacement of aging railcars, buses, rail track, stops and stations, and other infrastructure as it nears the end of its useful lifespan
- Study: Any project that does not have funding identified for right-of-way acquisition or construction. The study may include multiple design alternatives. Funding in the TIP is permitted for project planning or preliminary engineering only

## **Bicycle or Pedestrian Projects**

- Local Circulation: Projects that support local circulation within Activity Centers. These can include streetscaping, traffic calming, bikeshare, bicycle lanes, sidewalks, and multi-use paths
- Regional Facilities: Multi-jurisdictional projects, projects that improve transit station access, and/or projects that are part of the National Capital Trail network

#### Operations and Maintenance Programs

- Day-to-Day Operations and Maintenance: This can include activities like repaving roadways, inspecting and maintaining bridges, clearing snow and debris, servicing transit vehicles, maintaining and operating traffic signals, and paying train and bus operators
- Regional programs: This can include programs like regional ridesharing and traveler information programs

# Transit Service and Fare Assumptions

- Bus transit: New or updated routes, frequencies, and/or fare policies
- Rail transit: New or updated routes, frequencies, and/or fare policies
- HOV/HOT: New or updated lane restrictions and/or hours of operation

#### Step 4: Additional inputs for Air Quality Conformity Analysis

Other inputs that are required in order to perform the Air Quality Conformity Analysis include the following, which are gathered by staff with help from local, state, and other agencies and are not directly required as part of this solicitation:

- Baltimore area project inputs: Projects in the Baltimore Regional Transportation Board (BRTB) long-range transportation plan that are in jurisdictions in the TPB Modeled Area.
- Fredericksburg area project inputs: Projects in the Fredericksburg Area Metropolitan Planning Organization (FAMPO) long-range transportation plan that are in jurisdictions in the TPB Modeled Area.
- Calvert-St. Mary's area project inputs: Projects in the Calvert-St. Mary's Metropolitan Planning Organization (C-SMMPO) long-range transportation plan that are in jurisdictions in the TPB Modeled Area.
- Land-use forecasts for the modeled areas: Population and employment forecasts for the TPB Planning Area and jurisdictions outside the TPB Planning Area but within the TPB Modeled Area, including the Baltimore, Fredericksburg, and Calvert-St. Mary's metropolitan areas and Charles County (MD), Clark and Fauquier counties (VA), and Jefferson County (WV).
- Or you could just simplify it and say: Land Activity: Population and employment forecasts for the TPB Modeled Area Census-adjusted employment forecasts: Employment forecasts provided by COG are modified to reflect the latest Census estimates
- Other specialized trips: Estimates of external trips, through trips, and specialty-generator trips (e.g., for major sporting events).
- Vehicle registration information: Make, model, and year of all registered vehicles, used in the calculation of mobile emissions in the region.
- Non-travel related emissions model inputs: Air

temperature and humidity, fuel formulation, and inspection and maintenance program.

- Base-year transit assumptions: Route and schedule information for existing train and bus systems.
- Toll and fare updates: Existing toll and fare policies and usage, including toll collection methods, facility use by vehicle type, and hours of operation.

# Review, Comment, and Approval Process

The draft technical inputs will undergo a process of review, comment, and approval before they are included in the long-range transportation plan. The steps of this process are outlined below.

Board and Committee Review:

It is the TPB's responsibility to approve project, program, and policy submissions for inclusion in the long-range transportation plan. These initiatives have typically undergone extensive local development and review, however, the TPB and its committees play an important review role. Their tasks are to:

- Become acquainted with project and program details
- Ensure key questions are answered and details are provided
- Ensure consistency with locally adopted plans and priorities
- Ensure that sufficient local input from the public and local officials has been provided
- Discuss whether and how submissions support the concept "think regionally, act locally"



# Plan and TIP Update Schedule

12/16/20	The TPB will be asked to approve the Technical Inputs Solicitation document to initiate the Call for Projects.
2/12/21	Project inputs for the LRTP and Air Quality Conformity (AQC) analysis due to TPB staff.
3/5/21, 4/2/21	The TPB Technical Committee will review the conformity project inputs table in March and the draft inputs to the Plan and the draft AQC scope of work in April.
4/2/21- 5/3/21	Public comment period on inputs to the Plan/AQC analysis, and AQC scope of work. MWAQC TAC will review this information during the April meeting.
4/21/2021	TPB will receive a briefing on the draft inputs to the Plan/AQC analysis and the draft AQC scope of work.
5/19/21	The TPB will receive a summary of the public comments on the draft inputs to the Plan and AQC analysis. The TPB and the agencies sponsoring the projects will have the opportunity to discuss and advise staff on responses.
6/16/21	The TPB will review responses to comments and updates to inputs to the Plan and scope of work for the AQC analysis. The TPB will be asked to approve the inputs and scope, authorizing staff to begin analysis.
3/11/22	Transportation Improvement Program (TIP) inputs due for the FY 2023-2026 TIP
4/1/22	The TPB Technical Committee will review the draft results of AQC analysis for the updated Plan and FY 2023-2026 TIP.
4/1/22 - 5/1/22	Public comment period on the results of AQC analysis Determination for the updated Plan and FY 2023-2026 TIP.
4/2022	MWAQC and MWAQC TAC will review the draft results of the AQC analysis during their meetings.
4/20/22	The TPB will review the draft Plan, draft TIP, and AQC analysis and Determination.
5/18/22	The TPB will review the draft results of the AQC analysis for the Plan and FY 2023-2026 TIP. The TPB will also receive a summary of the comments received on the analysis. The TPB and the agencies sponsoring the projects will have the opportunity to discuss and advise staff on responses to comments.
6/15/22	The TPB will review the responses to the comments and the results of the AQC analysis. The TPB will be asked to approve the results of the AQC analysis and adopt the updated Plan and the FY 2023-2026 TIP.
	<ul> <li>2/12/21</li> <li>3/5/21, 4/2/21</li> <li>4/2/21-</li> <li>5/19/21</li> <li>6/16/21</li> <li>6/16/21</li> <li>4/1/22</li> <li>4/1/22</li> <li>4/2022</li> <li>4/2022</li> <li>5/18/22</li> <li>5/18/22</li> </ul>

# **Responsible Agencies**

Any municipal, county, state, regional, or federal agency with the fiscal authority to fund transportation projects is responsible for providing required project, program, and policy inputs for the Constrained Element of Visualize 2045 update. Inputs must be submitted by a TPB member jurisdiction or agency within the TPB's planning area (Figure 1).

# **District of Columbia**

District Department of Transportation (DDOT)

# **Suburban Maryland**

Maryland Department of Transportation (MDOT)

State Highway Administration (MDOT SHA)

Maryland Transit Administration (MTA) Maryland

Transportation Authority (MDTA)

Charles County Department of Public Works

Frederick County Department of Public Works

Montgomery County Department of Transportation

Prince George's County Department of Public Works and Transportation

Maryland-National Capital Park and Planning Commission (M-NNCPPC)

City of Frederick Planning Department

Gaithersburg Public Works Department

**Rockville Public Works Department** 

Takoma Park Public Works Department

# Regional

Washington Metropolitan Area Transit Authority (WMATA)

Eastern Federal Lands Highway Division of the Federal Highway Administration

Metropolitan Washington Airports Authority (MWAA)

# Northern Virginia

Virginia Department of Transportation (VDOT)

Virginia Department of Rail and Public Transportation (VDRPT)

Virginia Railway Express (VRE)

Potomac and Rappahannock Transportation Commission (PRTC)

Northern Virginia Transportation Authority (NVTA) Northern Virginia Transportation Commission (NVTC) Arlington County Department of Environmental Services\* Fairfax County Department of Transportation\*

Fauquier County Department of Community Development\*

Loudoun County Department of Transportation and Capital Infrastructure\*

Prince William County Department of Transportation\*

City of Alexandria Department of Transportation and Environmental Services\*

City of Fairfax Department of Public Works\*

City of Falls Church Department of Public Works\* City of Manassas Public Works Department\*

City of Manassas Park Public Works Department\*

\*Virginia local jurisdictions submit through VDOT but are still responsible for providing required information



# Regional and Federal Policies

# Regional Policy Framework and Priorities

The TPB's LRTP seeks to respond to both federal requirements and its own adopted set of policy goals and priorities. To a large extent, federal and regional goals intersect. The following pages summarize the federal requirements and the region's policy goals.

The TPB has worked continually to develop and adopt a set of consensus-based policy goals and priorities to inform local decision making on the types of projects, programs and polices it seeks for its LRTP and TIP. The <u>Vision</u>, adopted in 1998, is the overarching policy document that describes regional goals and objectives as well as strategies to achieve them. This vision informed the 2014 <u>Regional</u> <u>Transportation Priorities Plan</u>. The vision and goals focus on multimodal transportation solutions that give people greater choice in finding the travel mode that works best for them. It emphasizes the important role of land-use, especially strengthening the region's Activity Centers by providing highquality connections between centers and improving non-auto travel options within them. System maintenance is also paramount, recognizing that our existing roadways and transit systems must be in a state of good repair to be safe, efficient, and reliable.

# **Climate Resiliency**

In 2010, the TPB joined MWCOG's action to set greenhouse gas (GHG) reduction targets to mitigate the impact of climate change. Over the last decade the TPB completed two studies to evaluate strategies to address these targets, including the <u>What Would</u> <u>It Take</u> analysis and the <u>Multisector Working Group</u> study that identified the various types of projects, programs and policies that have the greatest potential to reduce GHG in the transportation sector.

In October 2020, the TPB endorsed new interim GHG reduction goals and new climate resiliency goals. These include a 2030 interim regional greenhouse gas reduction goal of 50% below 2005 levels by 2030; the region's climate resilience goals of becoming a Climate Ready Region and making significant progress to be a Climate Resilient Region by 2030; and the need to incorporate equity principles and expand education on climate change into CEEPC, COG and TPB members' actions to reach the climate mitigation and resiliency goals. This will require a reduction in vehicle miles traveled and associated emissions in Visualize 2045.

## Equity

In 2020, the TPB established equity as its fundamental value and as an integral part of all its activities and decisions. TPB asks the member agencies explicitly consider the equity impacts of the projects, programs and policies that they sponsor and propose for inclusion in the TPB's LRTP.

# Strategies for our Future: Seven Aspirational Initiatives

In 2018, the TPB adopted seven transportation initiatives grounded in the TPB's Vision to advance the Regional Transportation Priorities Plan. TPB noted that these ideas, if funded and enacted, would have the potential to significantly improve the region's transportation system performance compared to current plans and programs. The realization of these initiatives would not only improve mobility, accessibility and air quality in the region it would also contribute to the region's greenhouse gas reduction and climate resiliency goals.

The seven Aspirational Initiatives are:

- 1. Bring Jobs and Housing Closer Together by having more housing and jobs in central locations to take advantage of underused Metro stations and reducing single occupant auto commute trips.
- 2. Expand Bus Rapid Transit and Transitways throughout the region to provide people not only more transit options but also a reliable and fast bus service for work and non-work trips.
- 3. Move More People on Metrorail, having restored it to an excellent state of good repair, provide more frequent services with longer trains and expanded stations that are accessible by non-motorized modes.
- 4. Provide More Telecommuting and Other Options for Commuting to take advantage of the many jobs suitable to telework and provide employees with transit and non-motorized travel benefits and disincentivize commute parking.

- 5. Expand Express Highway Network strategically, in an environmentally sensitive manner to create a network that connects much of the region, with express bus systems operating and where carpools and vanpools are exempt from tolls.
- 6. Improve Walk and Bike Access to Transit, as investments that remove barriers to walking and biking to transit stations not only help to reduce auto travel but also helps to fully utilize the investments already made in high capacity transit.
- 7. Complete the National Capital Trail Network to create an extensive network of trails that provides walk and bicycle access to jobs and other activities by connecting communities across the region to activity centers.

The project submission form seeks detailed project information that will help staff assess how the next set of projects in the LRTP and TIP address regional priorities and federal planning requirements.

> Through this project technical inputs solicitation process the TPB requires its member agencies to prioritize investments on projects, programs, and policies to reduce greenhouse gas emissions, prioritize the aspirational strategies, and achieve COG's land use and equity goals as they submit their inputs for inclusion in the TPB's LRTP and TIP.



# Shared Regional Goals and Priorities

When agencies submit new projects, policies or programs for inclusion in the Visualize 2045 update, they will be asked to document how the initiatives support or advance regional goals, including equity and climate considerations, as shown in the table below. Agencies will also be asked how projects implement the Aspirational Initiatives.

Provide a Comprehensive Range of Travel Options	<ul> <li>Does this project promote non-auto travel or can it be expected to reduce VMT? Identify all travel mode options that this project provides, enhances, supports or promotes.</li> <li>Is this project physically in an Equity Emphasis Area (EEA)? How does it improve equity?</li> <li>Does this project improve accessibility for historically transportation-disadvantaged individuals (i.e., persons with disabilities, low incomes, and/or limited English proficiency)?</li> </ul>
Promote Regional Activity Centers	<ul> <li>Does this project begin or end in an Activity Center?</li> <li>Does this project connect two or more Activity Centers?</li> <li>Does this project promote non-auto travel within one or more Activity Centers?</li> <li>Does this project connect an Equity Emphasis Area to an Activity Center?</li> </ul>
Ensure System Maintenance, Preservation, and Safety	- Does this project contribute to enhanced system maintenance, preservation?
Maximize Operational Effectiveness and Safety	<ul> <li>Is this project primarily designed to reduce travel time on highways and/or transit without building new capacity (e.g., ITS, bus priority treatments, etc.)?</li> <li>Is this project expected to significantly reduce fatalities or injuries among motorists, transit users, pedestrians, and/or bicyclists?</li> </ul>
Protect and Enhance the Natural Environment	<ul> <li>Is this project expected to contribute to reductions in emissions of criteria pollutants, specifically, to attainment of ozone levels consistent with the National Ambient Air Quality Standard (NAAQS)?</li> <li>Is this project expected to contribute to meeting the regional goal of reducing greenhouse gasses by 50% below 2005 levels by 2030?</li> </ul>
Support Interregional and International Travel and Commerce	<ul> <li>Does this project enhance, support, or promote the following freight carrier modes: long-haul truck, local delivery, rail, or air freight carrier modes?</li> <li>Does this project enhance, support, or promote the following passenger carrier modes: air, Amtrak intercity passenger rail, intercity bus?</li> </ul>

# Federal Requirements and Policy Considerations

Visualize 2045 meets all federal requirements for a Metropolitan Planning Organization's longrange plan and was approved by the Federal Highway Administration and the Federal Transit Administration in December 2018. Any updates to Visualize 2045 must continue to meet these federal requirements in order to receive federal approval and for federal funding to flow to transportation projects in our region. The two main requirements are that the plan must:

- Identify all regionally significant projects and programs for which funding is reasonably expected to be available between now and 2045. Regionally significant projects and programs are those that add or remove capacity on the existing transportation system.
- Demonstrate that these projects and programs together support regional air quality improvement goals. An official Air Quality Conformity Analysis carried out by the TPB must show that forecast vehiclerelated emissions under the plan will not exceed approved regional limits.

Under federal law, the plan must also address ten federal planning factors, as identified by the U.S. Department of Transportation (USDOT). (See sidebar)

Updates to the constrained element of Visualize 2045 must meet a number of other federal requirements as well, including non-discrimination and equity, congestion management documentation, public participation, and others. For a full listing of these requirements, refer to the Resources and Maps section of this document.

#### FEDERAL PLANNING FACTORS

Federal law also identifies a list of planning factors meant to guide metropolitan transportation planning. Collectively, the projects, programs, and policies in Visualize 2045 must address these factors. Agencies will therefore be asked to identify which of the federal.

- Support the economic vitality of the metropolitan area, especially by enabling global competitiveness, productivity, and efficiency;
- Increase the safety of the transportation system for all motorized and non-motorized users;
- Increase the ability of the transportation system to support homeland security and to safeguard the personal security of all motorized and non- motorized users;
- 4. Increase accessibility and mobility of people and freight;
- Protect and enhance the environment, promote energy conservation, improve the quality of life, and promote consistency between transportation improvements and State and local planned growth and economic development patterns;
- 6. Enhance the integration and connectivity of the transportation system, across and between modes, for people and freight;
- 7. Promote efficient system management and operation;
- 8. Emphasize the preservation of the existing transportation system;
- Improve resiliency and reliability of the transportation system and reduce or mitigate stormwater impacts of surface transportation (New under the FAST Act); and
- 10.Enhance travel and tourism. (New under the FAST Act)



# Performance-Based Planning and Programming

The Fixing America's Surface Transportation (FAST) Act put forth seven National Goals for Performance-Based Planning and Programming (PBPP):

- 1. Safety
- 2. Infrastructure Condition
- 3. Congestion Reduction
- 4. System Reliability
- 5. Freight Movement and Economic Vitality
- 6. Environmental Sustainability
- 7. Reduced Project Delivery Delays

These goals mirror the goals in the TPB Vision and other regional policy documents. Following federal regulations on PBPP, a set of measures and targets were developed and approved by the TPB for Visualize 2045 for the following areas:

- Highway Safety Performance
- Pavement and Bridge Condition Performance
- Highway System Performance
- Congestion Mitigation and Air Quality Program Performance
- Transit Asset Management Performance
- Transit Safety Performance

Visualize 2045 was the first long-range transportation plan to document the performance targets adopted by the TPB in accordance with federal PBPP requirements. PBPP documentation was also included in the FY 2019-2024 TIP and the FY 2021-2024 TIP. The Performance-Based Planning and Programming section of the TIP documents provide analysis of the number of projects and amounts of funding using specific sources that pertained to each performance area.

During the development of the 2022 update of Visualize 2045 and the FY 2023-2026 TIP, agencies will be asked to provide additional information about projects that are aimed at improving these performance areas that may use funds outside of the sources traditionally associated with those goals. For instance, a project designed to increase safety may use National Highway Performance program rather than the Highway Safety Improvement program funding, but these investments should still be captured. Once these additional data points have been agreed upon, they will be reflected in the TIP database and the instructions in Appendix A.

TPB will continue to report and will add to existing performance measures beyond minimum federal requirements. Measures will be considered and developed for this LRTP to monitor progress in achieving regional priorities such as equity, greenhouse gas reductions, access to jobs and services, access to transit, vehicle miles traveled, and non-auto mode share.

# Basic Submission Instructions for Conformity Inputs

The TPB's Project InfoTrak system is a new on-line database application that will be used to collect project and program information from each agency. The database includes records for the LRTP, Air Quality Conformity Analysis, the TIP, Congestion Management documentation, and the Bicycle and Pedestrian Plan. The baseline data for inputs to the 2022 Update to Visualize 2045 are the projects included in the approved 2020 Amendment to Visualize 2045, approved in March 2020. The baseline inputs for the FY 2023-2026 TIP will be the projects and funding included in the FY 2021-2024 TIP, as amended through January 2022. Moving forward, the Project InfoTrak system will keep a record of all changes to projects in the LRTP and TIP and provide an archive of previous versions of every project or program.

Project InfoTrak has several levels of permissions from full editing capabilities to read-only access. Access to the system is available to staff from TPB member implementing agencies and representatives from Federal Highway Administration and the Federal Transit Administration who have approval roles for the LRTP, TIP and State TIPs. Please see Appendix A to this document for instructions on signing up for an account and submitting project information.

Recordings of three training sessions for the Project InfoTrak system are available online:

<u>Session 1</u> - June 9 <u>Session 2</u> - June 11 Session 3 - June 16 Project InfoTrak also includes a set of helpful tutorials on common tasks that users are likely to perform. In addition to these resources, TPB staff are available to provide one-on-one training to any new users. Project InfoTrak also features online support from the application developer, EcoInteractive.

# Amendments to the Plan and TIP

# Guidelines for Scheduled and Unscheduled Plan Amendments

After the TPB approves the 2022 Update to Visualize 2045, this will be the plan of record until it is required be amended. The next major update to the plan will be approved in 2026, at which time the TPB will revise the financial analysis of the plan.

While the long-range transportation plan is updated every four years, the TIP is updated on a two-year cycle. Like an update to the plan, any new TIP must be analyzed for air quality conformity. The TPB is scheduled to develop and approve the FY 2025-2028 TIP by mid-2024, and it will issue a revised version of this document in late 2023, calling for amendments to the plan to be included in the conformity analysis.

In the off-years between the approval of long-range transportation plan and TIP updates, agencies may, in consultation with TPB staff, determine that an off-cycle amendment and conformity analysis is required to include a project in the Plan and TIP. There will not be a new solicitation document provided for any off-cycle amendments, and the requesting agency(ies) will be responsible for covering the cost of additional staff time needed to produce the conformity analysis.

Funding for any new projects submitted during the interim TIP update or an off-cycle amendment must



be accounted for in the financial analysis of the 2022 Update of Visualize 2045. Otherwise, the submitting agency must submit a detailed financial plan for the project(s) indicating what new funding sources will be used to pay for construction, operations and maintenance.

# Guidelines for Amendments and Modifications to the TIP

See Appendix A for definitions and complete guidelines for submitting administrative modifications and amendments to the FY 2023-2026 TIP. All amendment requests to the TIP must be either included in the most recent Air Quality Conformity Analysis or be exempt from the air quality conformity Requirement.

Depending on their scale, amendments to the TIP can be approved at the monthly TPB Steering Committee meetings or elevated to the full TPB for approval as a part of its monthly agenda. This typically happens when a project is of a highprofile nature, or when an agency is requesting an update to project and funding information for one of the fiscal years in the TIP or for all four years. The latter example would also require a 30-day public comment and interagency review period.

Administrative modifications to the TIP may be requested during specified TIP Action periods established in the Project InfoTrak database. Modifications can be approved by TPB staff typically within two business days.

A tentative schedule for modifications and amendments to the FY 2023-2026 TIP will be provided at the time of its adoption in 2022. This schedule will be subject to change as a result of unplanned TIP amendment requests to be handled by the full TPB.

# **Resources and Maps**

The following resources and maps may be helpful for agencies and jurisdictions as they report on how their technical submissions support or advance regional goals and priorities.

TPB Vision www.mwcog.org/TPBvision

Regional Transportation Priorities Plan www.mwcog.org/RTPP

Activity Centers Map and List www.mwcog.org/ActivityCenters

Federal PBPP Targets www.mwcog.org/PBPP

Federal Regulations www.govregs.com/regulations/title23\_ chapterl\_part450\_subpartC\_section450.324

Congestion Management Process www.mwcog.org/cmp

Bike/Ped Plan www.mwcog.org/bikepedplan Equity Emphasis Areas Map www.mwcog.org/EquityEmphasisAreas

Region Forward www.mwcog.org/RegionForward

Transit Access Focus Areas (TAFA) www.mwcog.org/TAFA

National Capital Trail Network (NCTN) www.mwcog.org/NCTN

Safety Strategies www.mwcog.org/safety

Freight Plan www.mwcog.org/documents/2010/07/28/ national-capital-region-freight-plan-freight/

Contact Information		
Questions about the TIP and technical questions about Project InfoTrak and input submissions	Andrew Austin   <u>aaustin@mwcog.org</u>   (202) 962-3353	
Questions about transit assumptions and air quality conformity:	Jane Posey   jposey@mwcog.org   (202) 962-3331	
All other questions about Visualize 2045:	Stacy Cook <u>  scook@mwcog.org</u>   (202) 962-3335	



visualize 2045



# TECHNICAL INPUTS SOLICITATION: APPENDIX A

Project InfoTrak Documentation and Project Description Form Instructions

December 2020, Final



National Capital Region
Transportation Planning Board



# Project InfoTrak Documentation and Project Description Form Instructions

December 2020, Final

## About Visualize 2045 & The TPB

Visualize 2045 is the federally required long-range transportation plan for the National Capital Region. It identifies and analyzes all regionally significant transportation investments planned through 2045 to help decision makers and the public "visualize" the region's future.

Visualize 2045 is developed by the National Capital Region Transportation Planning Board (TPB), the federally designated metropolitan planning organization (MPO) for metropolitan Washington. It is responsible for developing and carrying out a continuing, cooperative, and comprehensive transportation planning process in the metropolitan area. Members of the TPB include representatives of the transportation agencies of the states of Maryland and Virginia and the District of Columbia, 24 local governments, the Washington Metropolitan Area Transit Authority, the Maryland and Virginia General Assemblies, and nonvoting members from the Metropolitan Washington Airports Authority and federal agencies. The TPB is staffed by the Department of Transportation Planning (DTP) at the Metropolitan Washington Council of Governments (COG).

#### Credits

Editor: Andrew Austin, DTP

Contributing Editors: Stacy Cook, Eric Randall, Jane Posey, Sarah Bond, DTP

## Acknowledgments

Kevin Harrison, Mark Rawlings, and Lezlie Rupert; District of Columbia Department of Transportation (DDOT)

Lara Bachman, Darren Bean, Tyson Byrne, Kandese Holford, Winstina Hughes, David Rodgers, and Kari Snyder; Maryland Department of Transportation (MDOT)

Cina Debastani, Regina Moore, and Norman Whitaker; Virginia Department of Transportation (VDOT)

Ciara Wiliams; Virginia Department of Rail and Public Transportation (DRPT)

Marci Malaster and Munkhchimeg Tumurbaatar; Washington Metropolitan Area Transit Authority (WMATA)

Sandra Jackson; Federal Highway Administration (FHWA)

Dan Koenig; Federal Transit Administration (FTA)

Nadia Bhatti and Jessie Yu; EcoInteractive, Inc.

Mike Farrell, Charlene Howard, Jessica Mirr, Wanda Owen, Eric Randall; COG, DTP



# Table of Contents

Section 1: Introducing Project InfoTrak	4
Getting Started: Signing Up for an Account and Logging In	4
Project InfoTrak Database Structure and Nomenclature	5
Relationship between LRTP and TIP records	5
Adoptions and Amendments	5
LRTP Numbering Conventions	
TIP Numbering Conventions	6
Section 2: Amendments and Administrative Modifications to the LRTP and TIP	
Procedures for Revisions to Visualize 2045 and the TIP	6
Definitions	7
Procedures	8
Administrative Modifications	8
Amendments	8
Dispute Resolution	9
TIP Actions	9
Section 3: Using The Project InfoTrak System	
Create A New LRTP Project	10
Update Existing Projects	11
Submitting In-Progress Projects	11
Section 4: Detailed Project Form Instructions	
LRTP and TIP Project Form Instructions	12
Administrative Area	12
Project Information	13
Congestion Management Process Information	17
Conformity Information	19
Environmental Review Information	20
Financial Plan Information	21
Financial Plan Example	22
ScheduleInformation	22
Regional Policy & Federal Planning Factor Support	23
The TIP Project Description Form Instructions	26
Section 5: Federal Funding Resources	

# Section 1: Introducing Project InfoTrak

Project InfoTrak is a new database application to gather detailed project information from TPB's implementing agencies. Project InfoTrak (or "InfoTrak" for brevity) collects information for the long-range plan (Visualize 2045 and its updates), the Transportation Improvement Program (TIP), the air quality conformity analyses of those documents, documentation of the Congestion Management Process, for verifying financial constraint of the plan and TIP, and for reporting on federal obligations of funds in the TIP. Replacing the previous system, the iTIP, InfoTrak will be used for the adoption of new plan and TIP documents, as well as for any subsequent amendments to them.

A variety of user roles in the system enables a wide swath of stakeholders to have access to and review the same sets of data. It also empowers more people to participate from local, state, regional, and federal levels. InfoTrak reduces duplicative processes and increases transparency for systems users at every level; from project creation and submission to the TPB, to state approvals of their own State Transportation Improvement Programs (STIPs), to federal approval of plans, air quality determinations, and state STIP updates and amendments.

Project InfoTrak was built and customized by our consultant, EcoInteractive. Provided as a "software as a solution" product, InfoTrak will include Help Desk support provided by EcoInteractive, as well as continual innovations to the product.

# Getting Started: Signing Up for an Account and Logging In

To log in or sign up for an account or to log in to the system, visit <u>www.mwcog.org/projectinfotrak</u>

(Note this will redirect you to a secure login at https://projectinfotrak.mwcog.org/secure/login).

To create a new account, follow the steps below:

- 1. Enter your email address, answer the Captcha image that is shown, and click "Submit".
- 2. Complete the user registration form shown. Note that the password is case sensitive while the username is not.
- 3. Select your agency name.
- 4. If you work with editing/adding projects in MWCOG's Long Range Plan, mark YES for 'Do you need access to LRTP' (this will be most of you).
- 5. Select user type:
  - a. For agency members entering and editing project information, select SPONSOR.
  - b. For federal review agency members, select FED FHWA or FED FTA
- 6. Once the system receives your Project InfoTrak User Account request, an email will be sent for email verification.
- 7. Finally, your user account must be granted access by an Administrator. Once approved as a user, Project InfoTrak will send an e-mail notification and you can begin to use the system. This may take anywhere from a few minutes to the next business day, depending on the time of the request. You will not be able to log in until you receive the notification that your account has been approved.

# Project InfoTrak Database Structure and Nomenclature

The introduction of the new project database system brings with it a few changes in the way "things are done." The new database structure changes the way we describe the relationship between LRTP and TIP records. and also uses a different vocabulary when we talk about approving and amending the long-range plan and the TIP. This section describes some of the fundamental changes resulting from the transition from the TPB's previous data-gathering system (iTIP) to Project InfoTrak.

# Relationship between LRTP and TIP records

The TIP is often described as the implementation of, or the first four years of the long-range transportation plan. Federal law requires that for a project to be in the TIP, it also must be included in the long-range transportation plan. This remains true in the Project InfoTrak system, just in a slightly different way, conceptually.

In the iTIP database, this was represented by assigning a parent-child relationship between LRTP projects and TIP projects, and also the air quality conformity records (for the purposes of this explanation, we'll presume there's a one-toone correlation between the TIP and conformity records and we'll focus on the relationship between the LRTP and TIP records). Aside from the scope of work (project limits, completion, cost, etc.) The LRTP project description form covered a wide range of information about the project (federal requirements, regional goals, environmental protections, etc.) and the TIP project description form captured other information (Complete Streets, bicycle and pedestrian accommodations, etc.) Due to the parentchild relationship, all TIP projects inherited certain data points from their parent records, whether they

were true or not. An update to a TIP record that changed the scope of work might also require that the LRTP record be updated as well, however there were no data-integrity enforcements in place to ensure that this happened.

In Project InfoTrak, the LRTP and TIP records all carry with them the same data points, but there is a distinction: a project is either in the LRTP or in the TIP. Since the TIP form contains all the same data points as the LRTP form, the requirement that any TIP project is included in the long-range plan is met. When a portion of an LRTP project is ready to move into the TIP, a new TIP record must be created and filled out from scratch. At the same time. The LRTP form must be updated to exclude the scope of work in the new TIP project (most likely reducing the project limits and cost). Moving forward, if there is any change to the scope of work of the TIP project, no updates are needed to the LRTP form. The projects can still be linked using the Associated Project ID fields and/or the Grouped Project fields.

#### Adoptions and Amendments

The term "Adoption" is used to refer to any initial board approval of a long-range plan or TIP document. The term "Amendment" is used to cover any formal amendments to plan or TIP approved by TPB or Steering Committee and administrative modifications approved by TPB staff. See Section 2 of this appendix for definitions of Amendments and Administrative Modifications.

#### LRTP Numbering Conventions

Each LRTP is given a version number, like 45-00. The first two digits indicate out-year of plan, and the second two indicates the version of the plan. Typically "-00" is used to refer to the initial adoption of a plan document. Version 45-00 would refer to the first Visualize 2045 as the quadrennial plan update that was adopted by the TPB in October 2018. The initial data import into InfoTrak included approved projects from the 2020 Amendment to Visualize 2045. In this naming convention, that would be 45-01.

For the 2022 Update to Visualize 2045, the out-year remains at 2045. Since the 2018 LRTP has been retroactively named 45-00, in order to differentiate the 2022 Update for Visualize 2045, this adoption will be referred to as 45-22. An amendment to that plan is scheduled for 2044 with the biennial TIP update. Presuming no off-cycle amendments are requested before that update, the LRTP version number will be 45-23. Conceivably there could be a 45-24 and 45-25 if an off-cycle amendment is requested between the 2022 amendment, TIP update, and again before the next four-year update.

#### **TIP Numbering Conventions**

A similar numbering convention is used for the TIP. The first two numbers in the TIP version refer to the annual element or first year of the program and the second two refer to the version, again with "-00" indicating the initial adoption of a TIP by the TPB. Amendments and modifications will be processed in groups and each amendment or modification grouping will increase the version number by one.

# Section 2: Amendments and Administrative Modifications to the LRTP and TIP

This section provides guidelines for amending and modifying the TIP in general. Following the approval of the 2022 Update to Visualize 2045 and the FY 2023-2026 TIP, a schedule will be published detailing the windows available for entering project and funding information for amendments and modifications for the remainder of the two-year TIP cycle.

# Procedures for Revisions to Visualize 2045 and the TIP

On January 16, 2008, the TPB adopted procedures for processing revisions to its Long-Range Transportation Plan and TIP. A revision is a change to the Long-Range Transportation Plan or TIP that occurs between scheduled periodic updates. A minor revision is an administrative modification and a major revision is an amendment. These procedures are in accordance with the US DOT planning regulations at 23 CFR 450. These procedures were amended by the TPB Steering Committee on December 5, 2014 and again on September 6, 2019.

According to 23 CFR 450.326: TIP Revisions and Relationship to the STIP, the regional TIP projects must be included without change in a federally approved state transportation improvement program (STIP) in order for them to receive federal funding. In this region, the District of Columbia Department of Transportation (DDOT), the Maryland Department of Transportation (MDOT), and the Virginia Department of Transportation (VDOT) each provide the project descriptions and funding information for the development of the regional TIP and Long-Range Transportation Plan. Each DOT has adopted procedures for revising its STIP. When it becomes necessary for a DOT to revise the project information in the TIP, its procedures must be consistent with the TPB procedures for revising its regional TIP. The TPB procedures are based upon the procedures adopted by DDOT, MDOT and VDOT. The procedures define what an administrative modification is and what an amendment is.

## Definitions

Administrative Modifications are minor changes to a project included in the Long-Range Transportation Plan, TIP or STIP that do the following:

- 1. Revise a project description without changing the project scope or conflicting with the environmental document;
- 2. Change the source of funds;
- 3. Change a project lead agency;
- Splits or combines individually listed projects; as long as cost, schedule, and scope remain unchanged;
- 5. Changes required information for grouped project (lump sum) listings; or,
- 6. Adds or deletes projects from grouped project (lump sum) listings as long as the funding amounts stay within the guidelines in number two above.
- 7. Revise the funding amount listed for a project's phases subject to the applicable definition of the funding limitations adopted by DDOT, MDOT, and VDOT for their respective STIPs.
  - a. For projects to be included in the DDOT STIP, the additional funding is limited to 20 percent of the project cost.
  - b. For projects to be included in the MDOT STIP, changes to the funding amount is limited based upon a sliding scale that varies by the total cost of the project as follows:
    - If the total project cost is less than \$3 million, an Administrative Modification shall be used for an increase or decrease in cost of up to 50% of the total project cost or \$1 million, whichever is less.

- If the total project cost is greater than \$3 million but less than \$10 million, an Administrative Modification shall be used for an increase or decrease in cost up to 30% of the total project cost.
- If the total project cost is greater than \$10 million, an Administrative Modification shall be used for an increase or decrease of cost up to 20% of the total project cost.
- c. For projects to be included in the VDOT STIP, the additional funding is limited based upon a sliding scale that varies by the funding source and amount listed for the project as follows:
  - For transit projects using FTA funds:
    - If the Approved STIP total estimated project cost is \$2 million or less, an Administrative Modification shall be used for an increase of up to 100% of the total project cost.
    - If the project cost is greater than \$2 million but is \$10 million or less, an Administrative Modification shall be used for in increase of up to 50% of the total project cost.
    - If the project cost is greater than \$10 million, an Administrative Modification shall be used for in increase of up to 25% of the total project cost
  - For highway projects using FHWA funds:
    - If the Approved STIP total estimated project cost is \$2 million or less, an Administrative Modification shall be used for an increase of up to 100% of the total project cost.
    - If the project cost is greater than \$2 million but is \$10 million or less, an

Administrative Modification shall be used for in increase of up to 50% of the total project cost.

- If the project cost is greater than \$10 million but is \$20 million or less, an Administrative Modification shall be used for in increase of up to 25% of the total project cost.
- If the project cost is greater than \$20 million but is \$35 million or less, an Administrative Modification shall be used for in increase of up to 15% of the total project cost.
- If the project cost is greater than \$35 million, an Administrative Modification shall be used for an increase of up to 10% of the total project cost

An Administrative Modification can be processed in accordance with these procedures provided that:

- It does not affect the air quality conformity determination;
- It does not impact financial constraint; and
- It does not require public review and comment.

Amendments are major changes to a project included in the Long-Range Transportation Plan, TIP or STIP that are not Administrative Modifications.

# Procedures

When it becomes necessary for a DOT to revise the information for a project in the Long-Range Transportation Plan or TIP, the agency will review the type of changes to the project and apply the above definitions to determine if it can be processed by the TPB as an administrative modification or an amendment. The DOT will then submit the project changes to the TPB and request that it take the appropriate action to approve either a project administrative modification or a project amendment.

#### Administrative Modifications

The TPB has delegated approval of Long-Range Transportation Plan and TIP project administrative modifications to the Director, Department of Transportation Planning of the Metropolitan Washington Council of Governments. Requests for Long-Range Transportation Plan and TIP project administrative modifications will be submitted to the Director or his or designee. The requests will be reviewed and those meeting the definition of administrative modification will be approved and forwarded to the requesting implementing agency. All TPB approved requests for Long-Range Transportation Plan and TIP project administrative modifications will be posted on the TPB web site. Once approved by the appropriate state DOT, the administrative modification will be incorporated into the STIP and no federal action will be required.

#### Amendments

**Requests for Long-Range Transportation Plan and** TIP project amendments will be submitted to the Chairman of the TPB. The requests will be reviewed by TPB staff and those meeting the definition of an amendment will be presented to the TPB Steering Committee. The Steering Committee will consider and be asked to approve project amendments that are non-regionally significant. Under the TPB Bylaws, the Steering Committee "shall have the full authority to approve non-regionally significant items, and in such cases, it shall advise the TPB of its action." The Steering Committee will consider and place all other project amendments on the TPB agenda for consideration and approval after meeting the applicable US DOT planning regulations for Long-Range Transportation Plan and TIP amendments.

All TPB approved requests for Long-Range Transportation Plan and TIP project amendments will be forwarded to the requesting DOT, the Federal Highway Administration (FHWA) and the Federal Transit Administration (FTA) and posted on the TPB web site. Once the TPB amendment is approved by the requesting DOT, the DOT will forward the amendment to FHWA and FTA for federal approval. After approval by FHWA and FTA, the amendment will be incorporated into the DOT's STIP. The FHWA and FTA approval will be addressed to the DOT with copies to the TPB.

## **Dispute Resolution**

If a question arises on the interpretation of the definition of an amendment, the TPB, the requesting DOT, FHWA and FTA (the parties) will consult with each other to resolve the question. If after consultation, the parties disagree on the definition of what constitutes an amendment, the final decision will rest with the FTA for transit projects and FHWA for highway projects.

## **TIP Actions**

For any agency to make an adjustment to the TIP, a TIP Action needs to be created in Project InfoTrak. When creating a TIP Action, the system administrator defines:

- the type of action (Adoption, Formal Amendment, or Administrative Modification),
- which agencies may submit edits to project information, and
- when agency staff may begin editing and the deadline for edits to be complete.

For each modification and amendment period, DDOT, MDOT, VDOT and WMATA will be enabled as submitting agencies by default. Any local agencies that need to request an amendment or modification should contact TPB staff to request access to the appropriately schedule action.

Each month typically allows approximately three weeks for modifications and then one week for amendments to be approved by the TPB Steering Committee. Some scheduling is condensed around holidays. The dates in the table are tentative and subject to change. Any revisions to the schedule will be provided to all implementing agencies at the earliest possible opportunity.

Any requests to amend the TIP that cannot be accommodated by the TPB Steering Committee (i.e. a complete annual element or full four-year revision) need to be arranged in advance with TPB staff so that they may be put on the appropriate TPB agendas and any comment periods may need to be scheduled. Please provide at least 60 days' notice of any request for an amendment that will require board approval.

During any open comment period or pending TPB approval of an amendment, no additional modifications or amendments will be permitted for the agency in review.

# Section 3: Using The Project InfoTrak System

# Create A New LRTP Project

To create a new project, click the "LRTP Adoption" link (to associate it with an open LRTP adoption) or "Amend LRTP" link (to associate it with an open amendment) or on the main menu.



Click "Create New Project" and choose the appropriate LRTP adoption or amendment for your new project.

After filling out details for the new project (see detailed instructions on following pages), save the project using the buttons at the bottom of the form:

- Save Use if further changes will need to be made to this project before submitting it for review.
- Submit for Review Use this option to submit the project to the MPO for review.
- Reset Form Use this option to clear the form.

When a project is submitted, an email is automatically sent to MPO users to alert them of a pending project needing review. If issues are found that would prevent the project from being reviewed (for example, invalid values or missing fields), a list of remaining requirements will be displayed at the top of the form:

After saving the new project, access the other tabs to enter additional details for the project.

If "Save" was chosen, the new project will be considered "In-Progress" and can be quickly accessed using the "In Progress" links under the "In Progress Amendments" or "In Progress Adoptions" sections of the main menu:

Your project has been saved Please resolve the following errors below.					
TIP ID: 4900 VERSION: 1 STATUS: In Progress - Complet LAST MODIFIED BY: Andrew Austin LAST MODIFIED DATE: 9/23/2020					
TIP Programming Obligation	Map Project IDS	Documents	Amendment History		
YOUR PROJECT HAS BEEN SAVED TO "IN PROGRESS." BEFORE SUBMITTING TO MWCOG, PLEASE RESOLVE THE FOLLOWING ERRORS: • SYSTEM IS REQUIRED • LOCATION TYPE IS REQUIRED • CAPACITY IS REQUIRED					

# **Update Existing Projects**

'In Progress' projects can be accessed (to continue to make edits to or submit the project) in several ways. In Progress projects can always be accessed via the toolbar at the top. The In-Progress projects are broken up by Amendment versus Adoption and by program type (TIP, Long Range Plan, Bike & Ped). To view all the 'In Progress' projects within one of these categories, click on 'VIEW ALL'.

In Progress projects can always be accessed on the main landing page. Again, In Progress projects are broken up by Amendment versus Adoption and by program type (TIP, Long Range Plan, Bike & Ped).

You can use 'Advanced Search' to search TIP projects in the system. Results that have an In-Progress icon next to them are projects in the In-Progress section.

To be able to make edits or submit the project, click the In-Progress icon for a particular project.

If you click on the Project ID instead, you'll be shown a read-only version of the project page.

## Submitting In-Progress Projects

There are two ways to submit an In-Progress project:

- 1. At the bottom of In Progress project pages there is a 'Save and Submit' button. When viewing the list of In Progress projects accessed either through the In Progress icon in the tool bar at the top or the In Progress link on the landing page, there is an ability to select projects in bulk and submit them.
- Not all projects will have a checkbox allowing them to be selected. These are projects that are missing some information required for submittal. Once required information has been entered and saved, then the checkbox will appear next to that project.

# Section 4: Detailed Project Form Instructions

## LRTP and TIP Project Form Instructions

This section provides line item instructions for each field on the project description form. Included on this form are data fields that serve as the inputs for Visualize 2045, the LRTP financial analysis (referred to on the form as RTP Programming) or TIP programming, the inputs for the air quality conformity analysis, the Congestion Management Process, and the Bicycle and Pedestrian Plan. The project description form is now the same for both LRTP and TIP projects since they are treated equally. The Programming Information section will provide instructions for both; programming for the Visualize 2045 financial analysis, and programming for the FY 2023-2026 TIP. Fields in BOLD RED type are required.

Each project description form has six tabs at the top of the form: RTP/TIP Programming, Obligation, Map, Project IDs, Documents, and Amendment History. Pages 12 -25 provide line-item instructions for the Programming tab. Descriptions and instructions for the remaining tabs will be provided in separate documentation. Please note that providing a mapped representation of the project on the Map tab is required for all new projects.

#### Administrative Area

ADOPTION/AMENDMENT GROUP PROJ GROUP NAME 45-00 LRTP ADOPTION 2019 2 No 3 GROUP NAME	LRTP ID 4 CE1202
1. Adoption/Amendment	This Indicates which version of the LRTP or TIP that the project is being submitted for. For the 2022 Update to Visualize 2045, 45-22. See the explanations in Section 2.
2. Grouped Project	"Yes" means the project is grouped together with other projects that are related or adjacent, such as a corridor or mega-project. This feature is new in Project InfoTrak and no projects are currently grouped together. This may be employed in consultation with agency staff during the development of the 45-22 LRTP Adoption.
3. Group Name	If you are associating this project with a grouped project, select the Project Group name from the drop-down list. Contact TPB staff if you wish to establish a new project grouping.
4. LRTP ID/TIP ID	Unique project ID number assigned to each long- range pan project when created.

# **Project Information**



- 5. Project Title -
- 6. Project Description -

Provide a brief, public-friendly name for the project

Describe the project as clearly as possible. Use public-friendly phrasing and avoid technical jargon where possible

7. Primary Project Type - - -

Classify the major purpose or nature of the project using one of the following values:

Transit	Roadways	Bridges	Other
<ul> <li>Administration</li> <li>BRT</li> <li>Bus</li> <li>Capital</li> <li>Ferries</li> <li>High Capacity</li> <li>Maintenance</li> <li>Operating</li> <li>Park and Ride</li> <li>Passenger Facilities</li> <li>Regional Fare Collection</li> <li>Rehab</li> <li>Vanpool</li> <li>Safety</li> <li>ITS/Technology</li> <li>CMAQ</li> <li>Other</li> </ul>	<ul> <li>Access Management</li> <li>Add Capacity/Widening</li> <li>Grade Separation</li> <li>HOV/Managed Lanes</li> <li>Interchange Improvement</li> <li>Intersection Improvement</li> <li>New Construction</li> <li>Reconstruction/Rehab/ Maintenance</li> <li>Resurface</li> <li>Signals/Signs</li> <li>Autonomous Vehicle Technology</li> <li>ITS Technology</li> <li>CMAQ</li> <li>Federal Lands Highway Program</li> <li>Other</li> </ul>	<ul> <li>New Construction</li> <li>Preventative Maint.</li> <li>Rehabilitation</li> <li>Rehab./Add Capacity</li> <li>Replace</li> <li>Replace/Add Capacity</li> <li>ITS/Technology</li> </ul> Active Transportation <ul> <li>Bike/Ped</li> <li>Safe Routes To Schools</li> <li>ITS/Technology</li> <li>Other Trails</li> </ul> Rail <ul> <li>Highway Grade Separation</li> <li>Protective Devices</li> <li>ITS/Technology</li> <li>Other</li> </ul>	<ul> <li>Alternative Fuel Infrastructure</li> <li>Debt Service</li> <li>Environmental Only</li> <li>Infrastructure Resiliency</li> <li>Intermodal Facilities</li> <li>Landscaping/Beautification</li> <li>Preliminary Engineering/ Environmental Analysis</li> <li>Study/Planning/Research</li> <li>Training</li> <li>Transportation Options</li> <li>Ridesharing</li> <li>Human Service Transportation Coordination</li> <li>TERMS</li> <li>Enhancements</li> <li>Freight Movement</li> </ul>

8. Lead Agency	The agency that is submitting (and will be responsible for updating) the project information. The default value for this field is the user's agency. Note: There may be instances where the actual implementing agency is different than the submitting agency. Please use the agency of the staff person submitting the information (or it won't show up next time you log in). In these cases, the name of the actual implementing agency should be entered in the Secondary Agency field.
9. Secondary Agency	Other agency working in conjunction with primary agency.
10. County	The county(ies) in which the project is wholly or partially located. Multiple values may be selected from the dropdown menu. Values selected in this field are used to populate the routes available to select from in the project System/Location field found at the bottom of this section. For projects in the District of Columbia, please select "Washington" as the county in order to fully populate the route selection. Sorry, City of Alexandria!
<b>11.</b> Municipality	The municipality(ies) in which the project is located. Multiple values may be selected from the dropdown menu.
12. Primary Contact	Name of project manager or point-of-contact for more information.
13. Phone	Phone number for project manager or point-of- contact for information.
14. Email	Email address for project manager or point-of- contact for information
15. URL	Website address for additional project information
16. Accommodations	Use the dropdown responses to indicate if the project:
	<ul> <li>Includes bicycle/pedestrian accommodations</li> <li>Does not include bicycle/pedestrian accommodations</li> </ul>

 Bicycle/pedestrian accommodations would not be applicable to this type of project

17. Complete Street Advance	Use the dropdown menu to indicate if the project:
	<ul> <li>Advances the jurisdiction's Complete Streets policy goals</li> <li>Not applicable to a Complete Streets policy</li> <li>Is exempt from the jurisdiction's Complete Streets policy because of criteria identified in the following question.</li> </ul>
18. Complete Street Exempt	Use the dropdown menu to identify one of the following exemption criteria to the Complete Streets policy:
	<ul> <li>Grandfathered</li> <li>User group prohibited by law</li> <li>Excessive cost</li> <li>Absence of need</li> <li>Environmental</li> <li>Historic preservation</li> <li>Accommodation of user group contrary to jurisdiction/agency policy or plans</li> </ul>
19. Project Location	Use this set of fields to describe the entirety of the project's physical location. The fields available will change based on the System and Location Type selected. Use the Conformity Information fields below to define the project for conformity modeling.
a. System	Select from the menu to indicate if the project is on:
	<ul> <li>Roadway System (Functional Class 1-3, 5)</li> <li>Local Street System (Functional Class 4)</li> <li>Transit System</li> <li>Non-Infrastructure (None of the above)</li> </ul>
b. Route	This field only appears if the roadway system type is selected. Identify the Interstate, US or state highway designation from the dropdown menu. The routes have been pre-populated based on the project's county(ies).

#### project's location type. The list of available options will change, based on the System selected: Roadways Local Streets Bridge Bridge Intersection Intersection Interchange • Non-Location Specific Road Segment Point Location Point Location Street Segment Various Locations Trail/Path Segment Non-Location Specific Various Locations Transit Non-Infrastructure • Non-Location Specific Other On Road Own ROW Full name of facility; e.g. "Capital Beltway," "East d. Facility Name Street," or "Red Line". To the extent possible, this field should be limited to actual street names or transit routes. e. From/To (Interchanges, - - -For projects that cover any distance on a facility, please identify the terminal limits of the project. For projects Cross Streets) identified as Interchanges, these fields are repurposed for the names of up to two intersecting facilities with interchanges. Similarly, for Location Type: Intersection, these are repurposed as "Primary and Secondary Cross Streets." f. Distance - - - - -Please identify the approximate length of the project in miles if a "From" and "To" are provided. g. Map -For any project that provides one or more specific locations, a map of the project will be required. You can click on this, or the Map tab at the top of the form to use the interactive project mapping feature. Please see the instructions on page 26 for more information. h. Bridge # - -For projects with Location Type: Bridge, please identify the federal bridge number. If "Various Locations" was selected as the project I. # Locations type, please identify the approximate number of locations the project will be implemented at, where possible.

## c. Location Type

Select from the menu the best option to describe the

## **Congestion Management Process Information**

The questions in this section address the federal requirement known as the Congestion Management Process (CMP). Please see <u>www.mwcog.org/CMP</u> for more information. These questions should be answered for every project. In addition, a Congestion Management Process Documentation Form should be completed for each non-exempt project or action proposing an increase in SOV capacity.

20 CMP 21 Traffic congestion conditions necessitate the proposed project or pro	gram and are Recurring -
21a Z If the congestion is on another facility, please identify it: Local F	-
<ul> <li>This project is capacity-increasing and on a limited access highway o</li> <li>The following exemption criteria are true about the project? (Choo</li> </ul>	r other principal arterial
20. CMP	Answer questions 21-22a, and if the answer to 22a indicates that a CMP documentation form is required, select "Yes" from this pull-down
21. Congested Conditions	Do traffic congestion conditions on this or another facility necessitate the proposed project or program? Check the box if this project is being planned specifically to address congestion conditions and indicate whether the congestion is recurring or non- recurring from the drop-down menu.
a. Other Facility	If the congestion is on a different facility, fill in the name of the congested parallel or adjacent route that this project is intended to relieve in the text box provided.
22. Capacity Increase	<ul> <li>Check this box if the project will increase capacity on an SOV facility of functional class 1 (limited access highway), 2 (principal arterial) or 5 (grade- separated interchange on limited access highway). The federally-mandated Congestion Management Process requires that alternatives to major highway capacity increases be considered and, where reasonable, integrated into capacity-increasing projects. Except if projects fall under at least one of the exemption criteria listed under part (a), projects in the following categories require a Congestion Management Process Documentation Form: <ul> <li>New limited access or other principal arterial roadways on new rights-of-way</li> <li>Additional through lanes on existing limited access or other principal arterial roadways</li> <li>Construction of grade-separated interchanges on limited access highways where previously there had not been an interchange.</li> </ul> </li> </ul>

22. a. CMP Exemptiom	<ul> <li>If the box for question 22 is checked, are any of the following exemption criteria true about the project? (Choose one, or indicate that none of the criteria apply): <ul> <li>The project will not use federal funds in any phase of development or construction (100% state, local, and/or private funding).</li> <li>The number of lane-miles added to the highway system by the project totals less than one lane-mile</li> <li>The project is an intersection reconstruction or other traffic engineering improvements, including replacement of an at-grade intersection with an interchange</li> <li>The project, such as a transit, bicycle or pedestrian facility, will not allow private single-occupant motor vehicles.</li> <li>The project consists of preliminary studies or engineering only, and is not funded for construction</li> <li>Construction cost for the project is less than \$10 million.</li> <li>None of the exemption criteria above apply to this project – a CMP Documentation Form is required. Use the link provided below to download a blank form. Fill this form out per the instructions for that form found later in this section, then upload it</li> </ul> </li> </ul>
----------------------	---

## **Conformity Information**

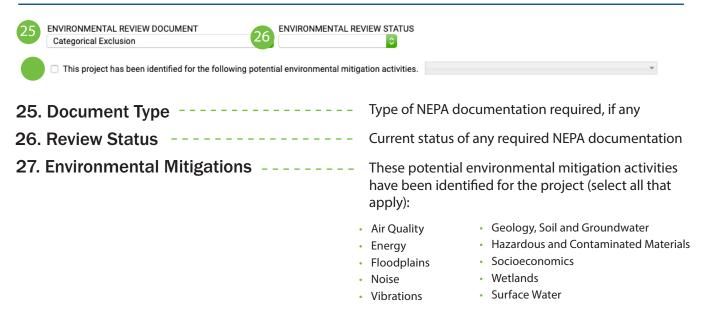
Use this section to provide sufficient detail on how the project should be coded by TPB staff. Multiple segment records may be required to distinguish pieces of the project that have different completion dates, improvement types, changes to number of lanes, etc.

If the project is required to be included in the air quality conformity analysis, at least one location segment must be entered here, including a duplication of the information in question 19. To add more segments, click "[ADD NEW LOCATION]".

Ye	DDEL 23					
	NOVE LOCATION]					
14	STEM ROUTE	LOCATION TYPE	FROM	-	TO	DIST MILE(S)
Ко	adways A VA 655		VA 286 Fairfax Co		VA 620 Braddock Road	
		CONFORMITY ID CONFORMITY	NUMBER AGENCY PHASE		FACILITY TYPE FROM	FACILITY TYPE TO
		9		Construct		Minor Artenal
		LANES FROM LANES TO	UNDER CONSTRUCTION		ED COMPLETION VEAR COMPLE	ETED YEAR
		0 4	<u> </u>	<u> </u>		
ADD	NEW LOCATION]					
23. N	lodel			The project is demand mod	s included in the r del	egional travel
24. C	conformity l	nformation		location reco project locat	ion fields describe	same manner as the ed in 19 a-f on pages
				15-16. See the fields there if		descriptions those
	g. Confor	rmity ID			y generated uniqu ntifier. This field is	,
	h. Confo	rmity Number 🧧				B staff that is used for ot editable by agency
	i. Agency	Phase ID		location reco project locat	ion fields describe e definitions and o	ach Conformity same manner as the ed in 19 a-f on pages descriptions those

j. Improvement Type	Pull-down field to identify type of improvement being made to the facility. The following values are available to select from:
	<ul> <li>Construct</li> <li>Acquisition</li> <li>Remove/Close</li> <li>Implement</li> <li>Lpgrade</li> <li>Implementation</li> <li>Downgrade</li> <li>Installation</li> <li>Close</li> <li>Reconstruct</li> <li>Landscaping</li> <li>Complete</li> <li>Rehabilitate</li> <li>Other</li> <li>Convert</li> <li>Study</li> <li>Modify</li> <li>Widen/Upgrade</li> <li>Widen/Upgrade</li> <li>Widen/Revise Ops</li> <li>Reduce Capacity</li> </ul>
k. Facility Type From/To	Number of lanes on facility before improvement
I. ROW Acquired	Right-of-way has been acquired for the facility
m. Under Construction	Construction has begun on the facility
n. Projected Completion	Estimated year that the project will be complete
o. Completed Year	Year that the project was completed (open to traffic) or implemented

## **Environmental Review Information**



## **Financial Plan Information**

Note: This section is an expansion of the LRTP form question that previously asked agencies to identify the types of funding (federal, state, local, etc.) that were anticipated to be used for the project. To enhance the Financial Plan for Visualize 2045, Update 2022, agencies are asked to provide projected amounts of each funding type and the approximate time frame (or band) of expenditure: the first four years (in the FY 2023-2026 TIP), the next six years (FY 27 – FY 32), or the remaining out-years of the plan (FY 33 – FY 45). This section uses Project InfoTrak's built-in programming tool which requires a higher degree of specificity on funding years and phase type than agencies are expected to report. See the instructions for the fields below and the example following the instructions for guidance on how to use this section to describe the projected expenditures. If the available data doesn't provide enough information to complete this level of detail, consult with TPB staff on the best alternate approach.

28.	a. FFY	Use this field to indicate in which of these three bands the various funding types are projected for programming: the first four years (in the FY 2023- 2026 TIP) the following six years (2027 – 2032) or the outyears of the plan (2033 – 2045). TPB staff will only report on the funding by band so users may select any fiscal year within each band. For simplicity and consistency, TPB staff recommends selecting the first fiscal year of a band (2023, 2027 or 2033).
	b. Fund Type	Select the first (or only) type of source that is anticipated to be used to fund the project: federal, state, local, private, bonds, or other. For the purposes of the financial plan and TIP District of Columbia- generated funding should be entered as state funding.
	c. Amount (Phases)	To the extent possible, identify the amount of funds (in year-of-expenditure dollars) from this record's source type to be programmed in the band identified. The financial plan does not analyze funding by project phase. TPB staff recommends that all funding amounts be entered in the "Other" column. The example below explains this further.
	d. Totals	The Total column and the Fiscal Year and Grant Total fields are automatically calculated and are not editable.

#### Financial Plan Example

If any amount of funding falls within the span of the proposed TIP (FY 2023-2026), submit the project as an amendment/adoption to the TIP rather than the LRTP. For LRTP projects, identify whether the anticipated programming is in the mid- term (the 6 years following the TIP, i.e. 2032) or in the out years of the plan. Identify projected costs for all phases of the project to the extent possible.

In this example a construction of a project is anticipated to cost \$500 million, with preliminary engineering (PE) projected at \$1 million, and right-of-way acquisition (ROW) at \$10 million. The project will be paid for using a federal funding program like the Surface Transportation Block Grant program which requires a 20% matching contribution.

FFY (OCT-SEPT)	FUND TYPE	AC/0	CP	STUDY	PLANNING	PE	ROW	CON	UT	OTHER	TOTAL
2030 -	Federal	•	-			\$800,000					\$800,000
2030 -	State or District Funding	•	Ŧ			\$200,000					\$200,000
Outer FY 🔻	Federal	•	-				\$8,000,000				\$8,000,00
Outer FY 🔹	State or District Funding	•	*				\$2,000,000				\$2,000,00
Outer FY 🔹	Federal	•	-					\$400,000,00			\$400,000,0
Outer FY 🔻	State or District Funding	•	•					\$100,000,00			\$100,000,0
		•	•								S
											-
		FFY 20	030	\$0	\$0	\$1,000,000	\$0	\$0	\$0	\$0	\$1,000,00
		FFY 20 FFY Outer		\$0 \$0	\$0 \$0	\$1,000,000 \$0		\$0 \$500,000,00	\$0 \$0		
			r FY				\$10,000,000			\$0	\$1,000,00 \$510,000,0 \$408,800,0
		FFY Outer	r FY Ieral	\$0	\$0	\$0 \$800,000	\$10,000,000 \$8,000,000	\$500,000,00	\$0	\$0 \$0	\$510,000,0

STIMATED TOTAL PROJECT COST IS EQUAL TO TOTAL PROGRAMME

## Schedule Information

29 ESTIMATED PROJECT COMPLETION DATE 30 ACTUAL PROJECT COMPLETION D	CURRENT IMPLEMENTATION STATUS
29. Estimated Project Completion	Estimated year that the project will be open to traffic or implemented.
30. Actual Project Completion	Use this field to indicate the year that the full scope of the project has been opened to traffic or implemented.
<b>31.</b> Current Implementation Status	Indicate the current status of the project using one of the following project milestones or activities:
	<ul> <li>Environmental Document/ Pre-Design Phase (PAED)</li> <li>Engineering/Plans Specifications and Estimates (PS&amp;E)</li> <li>ROW Acquisition</li> <li>Bid/Advertise Phase</li> <li>Contract/Project Award</li> <li>Construction/Project Implementation Begins</li> <li>Project Closeout</li> <li>No Project Activity</li> <li>Construction/</li> <li>Implementation Begins</li> <li>Conservation</li> <li>Construction/</li> <li>Implementation Begins</li> <li>Construction/</li> <li>Project Closeout</li> <li>Construction</li> <li>Project Closeout</li> <li>Construction</li> <li>Construction</li> <li>Project Closeout</li> <li>Construction</li> <li>Project Closeout</li> <li>Project Cancel</li> </ul>

## Regional Policy & Federal Planning Factor Support

The questions in this section address the goals identified in the Regional Transportation Priorities Plan (RTPP). Question 39 should be used to provide additional context of how this project supports the TPB Aspirational Initiatives the RTPP goals or other regional needs identified in the Technical Inputs Solicitation Project Submission Guide.

Does the project promote non-auto travel or can it be expected to reduce VMT?
Identify all travel mode options that this project provides, enhances, supports, or promotes.• Single Driver • Carpool/HOV • Metrorail • Commuter Rail • Streetcar/Light Rail • Walking• BRT • Express/Commuter Bus • Metrobus• Metropus • Determine• BRT • Express/Commuter Bus • Metrobus
Does this project improve accessibility for historically transportation-disadvantaged individuals (i.e., persons with disabilities, low-incomes, and/or limited English proficiency?)
ls this project physically in an Equity Emphasis Area (EEA)?
Please provide additional written information that describes how this project further supports or advances equity as described by the TPB July 2020 resolution.
Indicate if the project begins or ends within an activity center, connects two or more centers, and/ or promotes non-auto travel within one or more centers
Does this project begin or ends in an Activity Center?
Does this project connect two or more Activity Centers?
Does this project promote non-auto travel within one or more Activity Centers?
Does this project connect an Equity Emphasis Area to an Activity Center?

36. Maintenance	Does this project contribute to enhanced system maintenance or preservation?
37. Operations and Travel Demand	Does this project reduce travel time on highways and/or transit without building new capacity, (e.g., ITS, bus priority treatments, etc.)?
38. Safety	Is this project expected to significantly reduce fatalities or injuries among motorists, transit users, pedestrians, and/or bicyclists?
39. Reduce Emissions Pollutants	Is the project expected to contribute to reductions in emissions of criteria pollutants, specifically, to attainment of ozone levels consistent with the National Ambient Air Quality Standard (NAAQS)?
40. Reduce Greenhouse a Gases	Is this project expected to contribute to reductions in emissions of greenhouse gases by 50% below 2005 levels by 2030?
Additional response. b	If the answer to question #40 regarding contributing to greenhouse gas emission reductions was yes, then how is this project anticipated to reduce emissions? If 'No', please describe how the project will mitigate increased greenhouse gas emissions or vehicle miles traveled.
41. Promotes Freight	<ul> <li>This project enhances, supports, or promotes the following freight carrier modes (select all that apply):</li> <li>Air</li> <li>Local Delivery</li> <li>Long-Haul Truck</li> <li>Rail</li> </ul>
42. Passenger Carrier Modes	<ul> <li>This project enhances supports, or promotes the following passenger carrier modes (select all that apply):</li> <li>Air</li> <li>Amtrak Intercity Passenger Rail</li> <li>Intercity Bus</li> </ul>
43. Aspirational Initiatives	Please check each initiative that is implemented by this project. The aspirational initiatives are: (see next page)

44. Additional Policy a Framework b	<ul> <li>Bring Jobs and Housing Closer Together.</li> <li>Expand Bus Rapid Transit and Transitways Regionwide.</li> <li>Move More People on Metrorail.</li> <li>Provide More Telecommuting and Other Options for Commuting.</li> <li>Expand Express Highway Network.</li> <li>Improve Walk and Bike Access to Transit.</li> <li>Complete the National Capital Trail Network</li> <li>Please provide additional written information that describes how this project further supports or advances the TPB Aspirational Initiatives.</li> <li>Please provide additional written information that describes how this project further supports or advances other regional goals or needs.</li> </ul>
45. Federal Planning Factors	<ul> <li>This project supports the following planning factors (select all that apply):</li> <li>Emphasize the preservation of the existing transportation system.</li> <li>Enhance the integration and connectivity of the transportation system, across and between modes, for people and freight.</li> <li>Enhance travel and tourism</li> <li>Improve resiliency and reliability of the transportation system and reduce or mitigate stormwater impacts of surface transportation</li> <li>Increase accessibility and mobility of people</li> <li>Increase accessibility of the transportation system to support homeland security and to safeguard the personal security of all motorized and nonmotorized users.</li> <li>Increases the safety of the transportation system for all motorized and nonmotorized users.</li> <li>Promote efficient system management and operation.</li> <li>Protect and enhance the environment, promote energy conservation, improve the quality of life and promote consistency between transportation improvements and State and local planned growth and economic development patterns.</li> <li>Support the economic vitality of the metropolitan area especially by enabling global competitiveness productivity and efficiently.</li> </ul>

## The TIP Project Description Form Instructions

The fields and instructions for the TIP form are exactly the same as the LRTP form with the exception of the funding program area. Where the LRTP form features data on the financial analysis for Visualize 2045, the TIP form has programming tables for the FY 2023-2026 TIP.

FFY	Enter the federal fiscal year in which the funds are programmed for obligation. You may program funds beyond the window of the current TIP, which will be included in the Grand Total summaries below.
Fund Type	See the next section for a definition of and links to resources for more information on each funding source.
AC/CP	If your agency is programming Advanced Construction (AC) funds on a project the following conditions must be met:
	1. Any amounts designated as AC must note that in the pull-down menu in this column.
	2. The source for those funds must be listed as the anticipated federal source that the agency intends to use to pay back the state coffers.
	3. For any amount of AC programmed, there must be an equal amount of ACCP scheduled in the program. These amounts should be demonstrated within a year or two at most, of the initial AC programming.
Phase	Place the programmed funds in the appropriate column depending on which phase they are programmed for:
	<ul> <li>Study</li> <li>Planning</li> <li>PE – Preliminary Engineering</li> <li>ROW – Right of Way Acquisition</li> <li>CON – Construction Reserve for construction of roadway or transit facility infrastructure.</li> <li>UT – Utilities</li> <li>Other – Use for program operations, vehicle or other purchases, construction of maintenance facilities, debt service, or other purposes that don't comport to one of the phases above</li> </ul>

Total	This is a calculated field, summing the line item.
Grand Total Block	This block provides calculated totals by FFY, source, and a grand total. Note: this provides a running total of all fiscal years, prior to, including, and beyond the program window of the TIP.
Total Project Cost	Enter the total project cost in the field to the right. This should equal or exceed the amount of funding programmed in the calculated Grand Total field above. If it is less than the programmed amount, the system will present an error message when attempting to submit the TIP description form. If the project cost is equal to the amount programmed (or for perpetual, ongoing maintenance or operational programs), you can check the box on the left, indicating that the estimated total cost is equal to the total programmed amount.

## Section 5: Federal Funding Resources

The following sources are included in the Project InfoTrak database for programming. If additional or new sources are needed, please contact the EcoInteractive help desk.

## Federal Highway Administration – Title I Sources

#### Accelerated Innovation Deployment Demonstration Program (Demo)

The Accelerated Innovation Deployment (AID) Demonstration program provides incentive funding for activities eligible for assistance in any phase of a highway transportation project between project planning and project delivery including: Planning, financing, operation, structures, materials, pavements, environment, and construction that address the TIDP goals. The FHWA expects approximately \$10 million to be made available for AID Demonstration in each of Fiscal Years 2016 through 2020 from amounts authorized under section 6002 of the FAST Act.

https://www.fhwa.dot.gov/innovation/grants/edc4\_ aiddemo\_factsheet.pdf

#### Congestion Mitigation and Air Quality Improvement Program (CMAQ)

The FAST Act continued the CMAQ program to provide a flexible funding source to State and local governments for transportation projects and programs to help meet the requirements of the Clean Air Act. Funding is available to reduce congestion and improve air quality for areas that do not meet the National Ambient Air Quality Standards for ozone, carbon monoxide, or particulate matter (nonattainment areas) and for former nonattainment areas that are now in compliance (maintenance areas).

https://www.transportation.gov/sustainability/ climate/federal-programs-directory-congestionmitigation-and-air-quality-cmaq

### Federal Lands Access Program (FLAP)

The Federal Lands Access Program was established in 23 U.S.C. 204 to improve transportation facilities that provide access to, are adjacent to, or are located within Federal lands. The Access Program supplements state and local resources for public roads, transit systems, and other transportation facilities, with an emphasis on high-use recreation sites and economic generators.

https://highways.dot.gov/federal-lands/programsaccess

## High Priority Project (HPP)

The High Priority Projects Program (pre-MAP-21 23 U.S.C. 117) provided designated funding for specific projects identified in SAFETEA-LU. A total of 5,091 projects are identified, each with a specified amount of funding over the 5 years of SAFETEA-LU. The program was discontinued by MAP-21.

https://www.fhwa.dot.gov/programadmin/hpp.cfm

## Highway Safety Improvement Program (HSIP)

The Highway Safety Improvement Program is a core Federal-aid program with the purpose to achieve a significant reduction in traffic fatalities and serious injuries on all public roads, including non-State-owned roads and roads on tribal land. The HSIP requires a data-driven, strategic approach to improving highway safety on all public roads with a focus on performance.

https://safety.fhwa.dot.gov/hsip/

#### National Highway Freight Program (NHFP)

The FAST Act establishes a new National Highway Freight Program to improve the efficient movement of freight on the National Highway Freight Network (NHFN) and support several goals, including:

• investing in infrastructure and operational improvements that strengthen economic

competitiveness, reduce congestion, reduce the cost of freight transportation, improve reliability, and increase productivity;

- improving the safety, security, efficiency, and resiliency of freight transportation in rural and urban areas;
- improving the state of good repair of the NHFN;
- using innovation and advanced technology to improve NHFN safety, efficiency, and reliability;
- improving the efficiency and productivity of the NHFN;
- improving State flexibility to support multi-State corridor planning and address highway freight connectivity; and
- reducing the environmental impacts of freight movement on the NHFN. [23 U.S.C. 167 (a), (b)]

#### https://www.fhwa.dot.gov/fastact/factsheets/nhfpfs.cfm

#### National Highway Performance Program

The FAST Act continues the National Highway Performance Program, which was established under MAP-21. The NHPP provides support for the condition and performance of the National Highway System (NHS), for the construction of new facilities on the NHS, and to ensure that investments of Federal-aid funds in highway construction are directed to support progress toward the achievement of performance targets established in a State's asset management plan for the NHS.

#### https://www.fhwa.dot.gov/fastact/factsheets/ nhppfs.cfm

#### **Regional Surface Transportation Planning**

RSTP provides flexible funding to Northern Virginia, and similar regions across the country, that may be used for projects to improve and preserve conditions and performance on federal-aid highways, public bridges and tunnels, bicycle and pedestrian infrastructure, and transit capital projects. In Virginia, these funds are available to Metropolitan Planning Organizations (MPOs) with populations greater than 200,000. While the NVTA is not a federally designated MPO, it fulfills this function for Northern Virginia.

http://thenovaauthority.org/programming/cmaqrstp/

# State Transportation Innovation Council (STIC)

The State Transportation Innovation Council Incentive program provides resources to help STICs foster a culture for innovation and make innovations standard practice in their States. Through the program, funding up to \$100,000 per State per Federal fiscal year is made available to support or offset the costs of standardizing innovative practices in a State transportation agency or other public sector STIC stakeholder. The program is administered by FHWA's Center for Accelerating Innovation.

## Surface Transportation Block Program (STBG)

The FAST Act converts the long-standing Surface Transportation Program into the Surface Transportation Block Grant Program acknowledging that this program has the most flexible eligibilities among all Federal-aid highway programs and aligning the program's name with how FHWA has historically administered it. [FAST Act § 1109(a)]. The STBG promotes flexibility in State and local transportation decisions and provides flexible funding to best address State and local transportation needs.

https://www.fhwa.dot.gov/fastact/factsheets/stbgfs. cfm\_

#### Transportation Alternatives Program (TAP)

The FAST Act eliminates the MAP-21 Transportation Alternatives Program (TAP) and replaces it with a set-aside of Surface Transportation Block Grant (STBG) program funding for transportation alternatives (TA). These set-aside funds include all projects and activities that were previously eligible under TAP, encompassing a variety of smaller-scale transportation projects such as pedestrian and bicycle facilities, recreational trails, safe routes to school projects, community improvements such as historic preservation and vegetation management, and environmental mitigation related to stormwater and habitat connectivity.

https://www.fhwa.dot.gov/fastact/ factsheetstransportationalternativesfs.cfm

### Federal Transit Administration -Title III Sources

#### Section 5303, Section 5304 – Metropolitan and State Planning Program

Provides funding and procedural requirements for multimodal transportation planning in metropolitan areas and states that is cooperative, continuous and comprehensive, resulting in long-range plans and short-range programs of transportation investment priorities. The planning programs are jointly administered by FTA and the Federal Highway Administration (FHWA), which provides additional funding.

https://www.transit.dot.gov/funding/ grants/metropolitan-statewide-planningand-nonmetropolitan-transportationplanning-5303-5304

#### Section 5307 - Urbanized Area Formula Program

The Urbanized Area Formula Funding program (49 U.S.C. 5307) makes federal resources available to urbanized areas and to governors for transit capital and operating assistance in urbanized areas and for transportation-related planning.

https://www.transit.dot.gov/funding/grants/ urbanized-area-formula-grants-5307

#### Section 5309 - New Starts

Provides grants for new and expanded rail, bus rapid transit, and ferry systems that reflect local priorities to improve transportation options in key corridors.

https://www.transit.dot.gov/funding/grantprograms/capital-investments/fact-sheet-fixedguideway-capital-investment-grants-new

## Section 5310 - Elderly & Persons with Disabilities Program

This program (49 U.S.C. 5310) provides formula funding to states for the purpose of assisting private nonprofit groups in meeting the transportation needs of older adults and people with disabilities when the transportation service provided is unavailable, insufficient, or inappropriate to meeting these needs.

https://www.transit.dot.gov/funding/grants/ enhanced-mobility-seniors-individuals-disabilitiessection-5310

#### Section 5311 – Formula Grants for Rural Areas

The Formula Grants for Rural Areas program provides capital, planning, and operating assistance to states to support public transportation in rural areas with populations of less than 50,000, where many residents often rely on public transit to reach their destinations. The program also provides funding for state and national training and technical assistance through the Rural Transportation Assistance Program.

https://www.transit.dot.gov/rural-formulagrants-5311

#### Section 5337 - State of Good Repair Grant Funds

The State of Good Repair Grants Program (49 U.S.C. 5337) provides capital assistance for maintenance, replacement, and rehabilitation projects of highintensity fixed guideway and bus systems to help transit agencies maintain assets in a state of good repair. Additionally, SGR grants are eligible for developing and implementing Transit Asset Management plans.

https://www.transit.dot.gov/funding/grants/stategood-repair-grants-5337\_

#### Section 5339 (a) - Alternatives Analysis Funding

The objective of the Alternatives Analysis program (49 U.S.C. 5339) is to assist in financing the evaluation of all reasonable modal and multimodal alternatives and general alignment options for identified transportation needs in a particular, broadly defined travel corridor.

https://www.transit.dot.gov/funding/grants/ alternatives-analysis-5339

#### Section 5333 (b) – Bus and Bus Facilities Discretionary Program

The purpose of the Bus Program is to improve the condition of the nation's public transportation bus fleets, expand transportation access to employment,

educational, and healthcare facilities, and to improve mobility options in rural and urban areas throughout the country.

https://www.transit.dot.gov/funding/applying/ notices-funding/5339b-bus-and-bus-facilitiesdiscretionary-program-bus-program-2016

#### Section 5339 (c) - Low or No Emission Vehicle Program

The Low or No Emission Competitive program provides funding to state and local governmental authorities for the purchase or lease of zero-emission and low-emission transit buses as well as acquisition, construction, and leasing of required supporting facilities. Under the FAST Act, \$55 million per year is available until fiscal year 2020.

https://www.transit.dot.gov/funding/grants/lowno

#### Passenger Rail Investment and Improvement Act of 2008 (PRIIA)

Sec. 106 of this bill provides the authorization for capital and preventative maintenance projects for the Washington Metropolitan Area Transit Authority (WMATA).

https://www.congress.gov/bill/110th-congress/ house-bill/6003/text

## **Other Funding Sources**

AC	Advanced Construction
ACC	Advanced Construction Conversion
DOD - OEA	Department of Defense, Office of Economic Grant Anticipation Revenue Vehicles (Bonds)
GARVEE	National Park Service
NPS	National Recreational Trails Program
NRT P3	Private-Public Partnership
PRIV	Private Developer
WIP	WMATA Insurance Proceeds

## 2022 UPDATE TO VISUALIZE 2045 BLANK DESCRIPTION FORM



National Capital Region Transportation Planning Board



National Capit	al Region on Planning Board		VISUALIZE 2045 Long Range Transportation Plan and the FY 2023-2026 TRANSPORTATION IMPROVEMENT PROGRAM						
Administrative Area			PROJECT DESCRIPTION FORM						
1. Adoption/Amendment	2. Grouped Project?	3. Group Name	4. CE ID/TIP ID						
Project Information									
5. Project Title									
6. Project Description									
7. Primary Projec Type									
	<b>•</b>								
8. Lead Agency	9. Secondary Agency	10. County	11. Municipality						
12. Primary Contact	13. Phone	14. Email	15. URL						
16. Accommodations	17. Complete Street Advance	18. Complete Street Exempt							
19. Project Location	a System	b. Route	c. Location Type						
19. Project Location	a. System								
d. Facility Name	e. From	e. To	f. Distance						
k. Bridge #	I. # of Locations		8,op						
Congestion Managem	nent Process Information								
20. CMP 📃									
21. Traffic congestion condit	ions necessitate the proposed pro	ject or program and are							
21 a. If the congestion is on	another facility, please identify it:								
22. This project is capacity-i	ncreasing and on a limited access	highway or other principal arte	erial						
22 a. The following exemption	on criteria are true about the proje	ect? (Choose one, or indicate th							
23. Model	ח								
23. Model	a. System	b. Route	c. Location Type						
			•••••••••••••••••••••••••••••••••••••••						
d. Road Name	e. From	e. To	f. Distance						
g. CON ID	h. Conformity Number	i. Agency Phase ID							
j. Improvement Type	k. Factility Type From	k. Facility Type To	I. Ln From I. Ln. To						
m. ROW Acquired	n. Under Construction	o. Projected Completion	p. Completed Year						
			Environmental Review Information						
Environmental Review 25. Document Type	26. Review Status								

#### **Programming Information**

28. LRTP Funding							
a. FFY (Band)	b. Fund Type	c. Phases	<del> </del>	d. Total			
Schedule Information			<u> </u>	LI			
29. Estimated Completion 2	28. Actual Completion	30. Current Implementatio	on Status				
Dertional Palian & Fadam			1				
Regional Policy & Federa 32 a. This project promotes non			n				
1		_					
32 b. Please identify all travel mode options that this project promotes, enhances, or supports.							
<ul> <li>33. This project improves accessibility for historically transportation-disadvantaged individuals (i.e., persons with disabilities, low-incomes, and/or limited English proficiency)</li> </ul>							
34 a. This project is physically lo	ocated in an Equity Emphasis	Area (EEA)					
34 b.Please provide additional written information that describes how this project further supports or advances equity as described by the TPB July 2020 resolution.							
35 a. This project begins or end	s in an Activity Center.						
35 b. This project connects two	or more Activity Centers.						
35 c. This project promotes non-	-auto travel within one or mor	e Activity Centers.					
35 d. This project connects an E	quity Emphasis Area to an Act	ivity Center?					
36. This project contributes to enhanced system maintenance or preservation.							
37. This project is primarily design bus priority treatments, etc.).	37. This project is primarily designed to reduce travel time on highways and/or transit without building new capacity (e.g., ITS, bus priority treatments, etc.).						
38. Is this project expected to sign	nificantly reduce fatalities or inju	uries among motorists, transit u	users, pedestrians, and/	or bicyclists?			
39. This project is expected to contribute to reductions in emissions of criteria pollutants, specifically, to attainment of ozone levels							
consistent with the National A	mbient Air Quality Standard	(NAAQS).					
40 a. This project is expected to c	ontribute to reductions in emiss	ions of greenhouse gases by 5	0% below 2005 levels b	oy 2030.			
40 b. If the statement above was checked as "Yes," describe how this project is anticipated to reduce emissions. If 'No', please describe how the							
project will mitigate increased greenhouse gas emissions or vehicle miles traveled.							
41. This project enhances, supp	orts, or promotes the following	g freight carrier modes.		▼			
42. This project enhances, supp	orts, or promotes the following	g passenger carrier modes.		Ŧ			
43. Please check each initiative	that is implemented by this p	roject.		▼			
44 a. Please provide additional written information that describes how this project further supports or advances the TPB Aspirational Initiatives							
44 b. Please provide additional written information that describes how this project further supports or advances other regional goals or needs							
45. Federal Planning Factors: Th	his project supports the follow	ing planning factors (select a	II that apply)	⊡			