Impact of Forecast Growth in Activity Centers on Future Travel Demand

Robert E. Griffiths

National Capital Region Transportation Planning Board
January 15, 2014

The What and Why of Activity Centers

What are activity centers?

- Existing urban centers, priority growth areas, traditional towns, transit hubs
- Places planned to be the focal points of the region's growth in coming decades

Why are they useful?

- Monitor amount of regional growth forecast to occur in planned growth centers
- ➤ Evaluate how the TPB's Constrained Long Range Plan serves and supports these planned growth centers

Origin/History of Regional Activity Centers

• TPB Vision (1998)

➤ Called for the identification of Activity Centers for better coordination of land use and transportation planning

2002 Activity Center Maps

➤ Original Activity Centers — Round 6.1

Round 7.0 Update

Completed in 2005 and further updated in 2007

New Activity Centers - 2013

Major update to better align local and regional planning process

Process for Identifying New Activity Centers

- Planning Directors initiated discussion on redefining Activity
 Centers to better align with local planning efforts
- Criteria for defining Activity Centers were developed
- COG Planning Staff drafted list of initial centers
- COG Planning Staff met with each jurisdiction, individually, to review and refine the identification of their Activity Centers
- Conceptual Activity Centers Map developed
- Geographic boundaries of Activity Centers defined

Activity Center Criteria

Required Attributes

- Local Policy: Identified as center/ priority growth area in <u>locally-adopted</u> <u>land use plan</u>
- ➤ **Density:** Employment + population density within top half of densities in the jurisdiction by 2040

Additional Attributes (any 2 of 4 required)

- > High intersection density
- High capacity transit (existing or planned)
- ➤ Mix of land uses (office, retail, housing, etc.)
- ➤ Housing + Transportation costs


Key Outcomes / Changes

Consistent with Local Planning

Links local and regional priorities

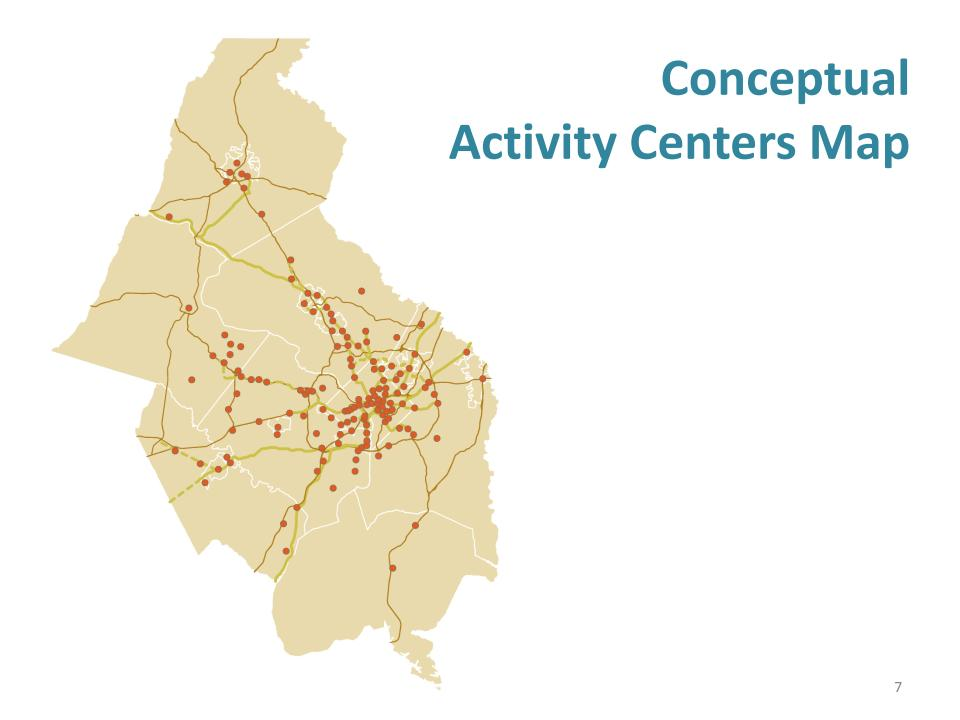
More, Smaller Centers

- > Old centers: 59; New centers: 141
- ➤ Old centers 4% of Regional Land Area, New centers 9%



Aligned with Existing & Planned Transit Networks

- > 70% of new centers to be served by rail transit by 2040
- Additional 14% of centers to be served by Metrobus Priority Corridor Network (PCN)
- ➤ A total of 166 of Metrorail, Light Rail, and Commuter Rail Stations will serve Activity Centers in 2040



District of Columbia Activity Centers

Brookland	Minnesota Ave	
Capitol Hill	Monumental Core	
Capitol Riverfront	New York Avenue Corridor	
Columbia Heights	NoMa	
Downtown DC	Poplar Point	
Dupont	Rhode Island Ave Metro	
Farragut Square	Southwest Waterfront	
Fort Totten	St. Elizabeth's	
Friendship Heights (also in MD)	Stadium Armory	
Georgetown	U / 14th Street Corridor	
H Street	Walter Reed	
McMillan / Old Soldiers Home	West End	

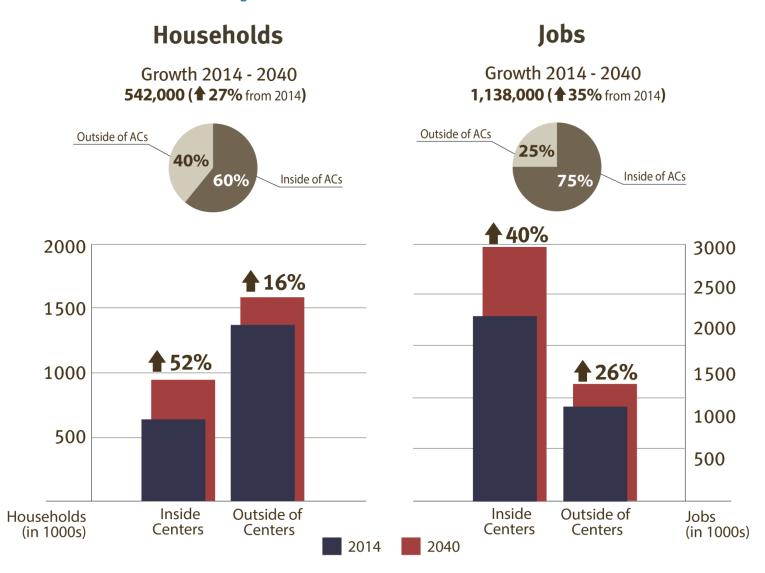
Maryland Activity Centers

Bethesda	Greenbelt	Port Towns
Bowie MARC	Grosvenor	Prince George's Plaza
Bowie Town Center	Jefferson Tech Park	Rock Spring
Branch Ave	Kensington	Rockville - Montgomery College
Brunswick	King Farm / Rockville	Rockville - South / Twinbrook
	Research Center / Shady Grove	
Capitol Heights / Addison Road	Konterra	Rockville - Tower Oaks
(also in DC)		
Clarksburg	La Plata	Rockville - Town Center
College Park	Landover Mall	Silver Spring (also in DC)
Downtown Frederick	Landover Metro	Suitland
East Frederick Rising	Langley Park	Takoma Park
Fort Detrick	Largo Town Center / Morgan Blvd	Urbana
Francis Scott Key Mall	Life Sciences Center / Gaithersburg	Waldorf
	Crown	
Gaithersburg - Central	National Harbor	West Hyattsville Metro
Gaithersburg - Kentlands	Naylor / Southern Ave	Westphalia
Gaithersburg - Metropolitan	New Carrollton	Wheaton
Grove		
Germantown	NIH / Walter Reed National	White Flint
	Military Medical Center	
Glenmont	Olney	White Oak / FDA
Golden Mile	Oxon Hill	

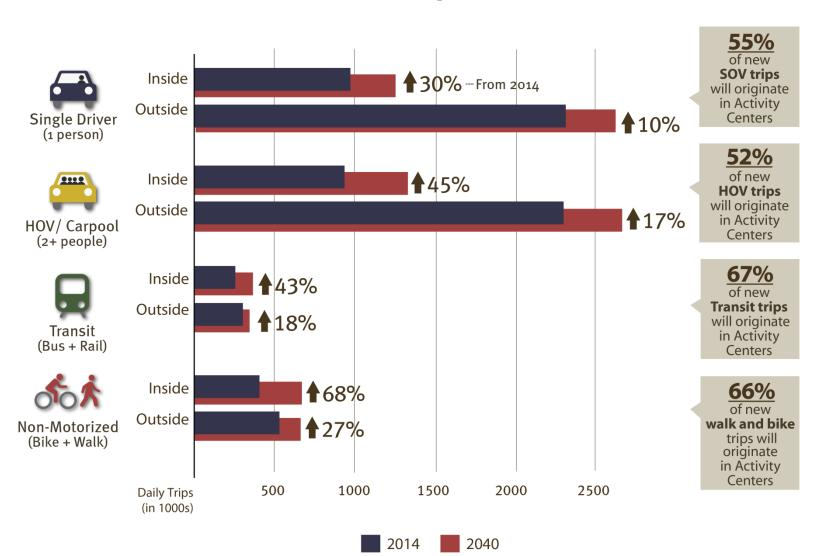
Virginia Activity Centers

Annandale	Dulles Town Center	Potomac Shores
Arcola	Fairfax Center	Potomac Town Center
Ashburn	Fairfax City	Potomac Yard
Bailey's Crossroads / Western		
Gateway	Fairfax Innovation Center	Reston Town Center
Ballston	Fort Belvoir	Rosslyn
Beacon / Groveton	Fort Belvoir North Area	Route 28 Central
Beauregard	Gainesville	Route 28 North
Beltway South	George Mason University	Route 28 South
Braddock Road Metro Area	Herndon	Route 606 Transit Area
Carlyle / Eisenhower East	Huntington / Penn Daw	Route 772 Transit Area
Centreville	Hybla Valley / Gum Springs	Seven Corners
City of Falls Church	Innovation	Shirlington
City of Manassas	King Street / Old Town	Springfield
City of Manassas Regional Airport	Landmark / Van Dorn	Tysons Central 123
Clarendon	Leesburg	Tysons Central 7
Columbia Pike Town Center	Manassas Park	Tysons East
Columbia Pike Village Center	McLean	Tysons West
Courthouse	Merrifield / Dunn Loring	Vienna
Crystal City	North Woodbridge	Virginia Square
Dulles East	Pentagon	Wiehle - Reston East
Dulles South	Pentagon City	Yorkshire

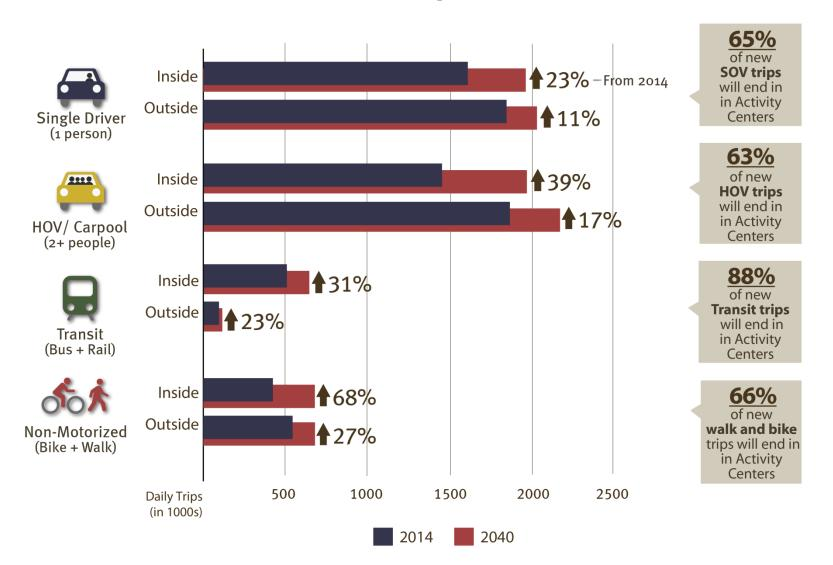
Shares of Regional Growth in Activity Centers 2014 to 2040



Growth in Travel by Mode <u>Originating In</u> and Outside of Activity Centers 2014 to 2040



Growth in Travel by Mode <u>Destined To</u> and Outside of Activity Centers 2014 to 2040



Major Conclusions

- > The new Activity Centers more accurately portray planned growth areas in local Comprehensive Plans and are better aligned with the region's long-term investments in transit.
- ➤ More than 60% of the region's forecast household growth and 75% of its employment growth between 2014 and 2040 is now expected to occur in the newly defined Activity Centers.
- Because of the concentration of the region's future growth in these centers, the greatest increases in regional travel by transit, walking and biking between 2014 and 2040 are expected to occur in travel to, from and within the new Activity Centers.
- Local jurisdiction plans to encourage more mixed-use development in these Activity Centers and to accommodate more of the region's future growth in them are supportive of COG's Region Forward agreement, the TPB Vision and the strategies in the TPB Regional Transportation Priorities Plan.