PLANNING DATA AND RESEARCH PROGRAM OVERVIEW

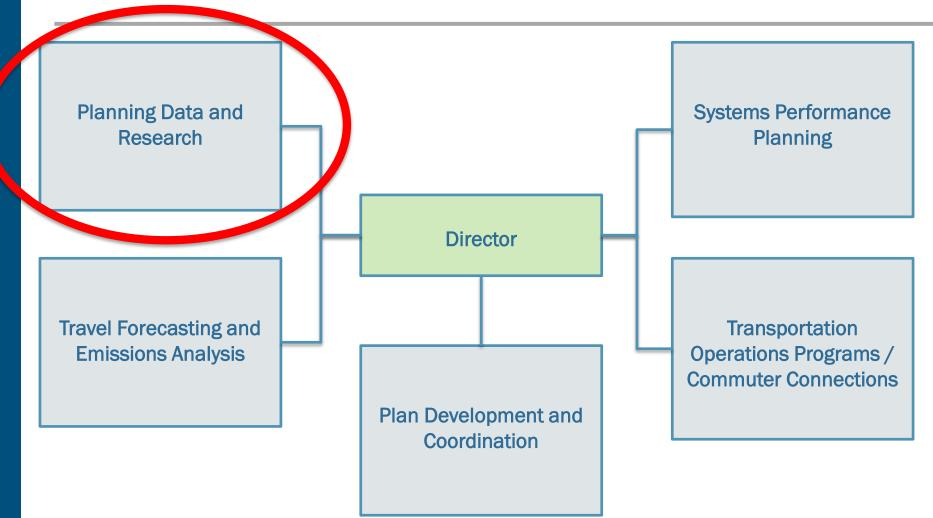
Timothy Canan, AICP Director, Planning Data and Research

TPB Citizens Advisory Committee December 12, 2019





Department of Transportation Planning





Planning Data and Research

Planning Data Resources

- Geographic Information System
- Regional Transportation Data
 Clearinghouse

Continuous Airport Systems Planning

- Air Passenger Survey
- Ground Access Forecasts
- Regional Air System Plan Update

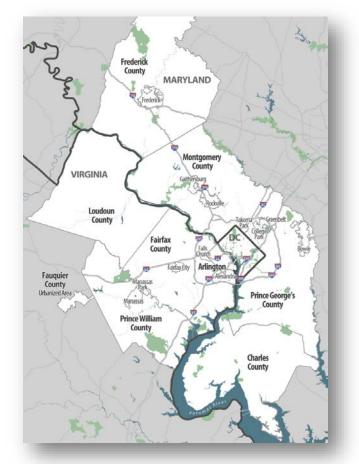
Planning Research and Assistance

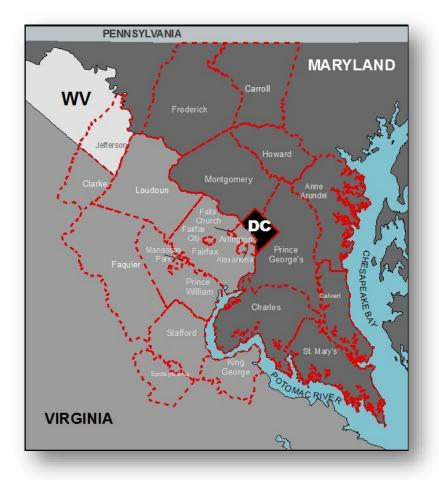
- Travel Trends Analysis
- Travel Monitoring
- Technical Assistance Projects
- Land Use & Transportation
 Planning Coordination



Planning Data Resources

Geographic Information Systems







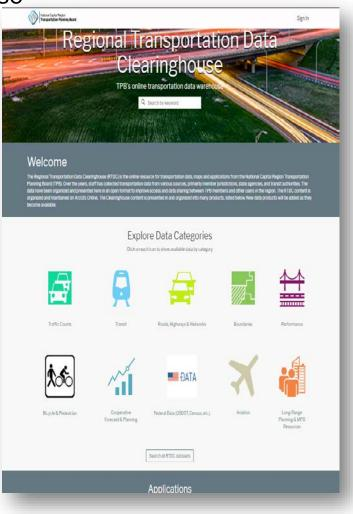
National Capital Region Transportation Planning Board

Planning Data Resources (2)

Regional Transportation Data Clearinghouse

https://gis.mwcog.org/rtdc

- TPB staff collects transportation data from various sources, primarily member jurisdictions, state agencies, and transit authorities.
- Data are packaged into the web-based RTDC.
- RTDC developed to improve access and data sharing between TPB member, jurisdictional partners, as well as other interested parties.





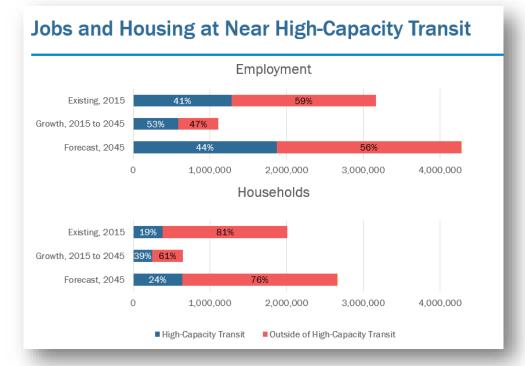
Planning Research & Assistance

- Travel Trends Analysis
 - Surveys
 - Regional Travel Survey
 - Geographic-focused surveys
 - Transit Surveys
 - "Deep dive" analysis of other COG/TPB surveys
 - Travel Trends Reports
- Travel Monitoring
 - HOV, Toll and Express Lanes use and occupancy
 - Non-motorized counts
- Technical Assistance



Planning Research & Assistance (2)

- Regional Land Use and Transportation Planning Coordination
 - Coordinate Cooperative Forecasting with COG Department of Community Planning and Services
 - Land Use and Transportation Analysis





National Capital Region Transportation Planning Board

Continuous Airport Systems Planning

Goal: To provide a process that supports the planning, development, and operation of airport facilities and the transportation facilities that serve the airports in a systematic framework for the Washington-Baltimore region

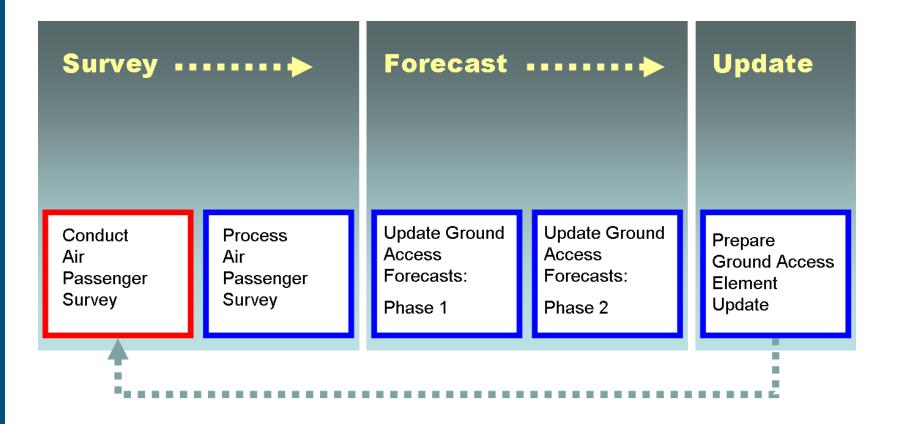
Origin: Conducted by TPB since 1978

Supported by:

- Federal Aviation Administration (FAA)
- Maryland Aviation Administration (MAA)
- Metropolitan Washington Airports Authority (MWAA)



Continuous Airport Systems Planning (2)





National Capital Region Transportation Planning Board

Timothy Canan, AICP

Director, Planning Data and Research (202) 962-3280 tcanan@mwcog.org

mwcog.org/tpb

Metropolitan Washington Council of Governments 777 North Capitol Street NE, Suite 300 Washington, DC 20002



National Capital Region Transportation Planning Board