Arlington's Complete Streets

POLICIES & PRACTICES



3/21/2012

The Master Transportation Plan

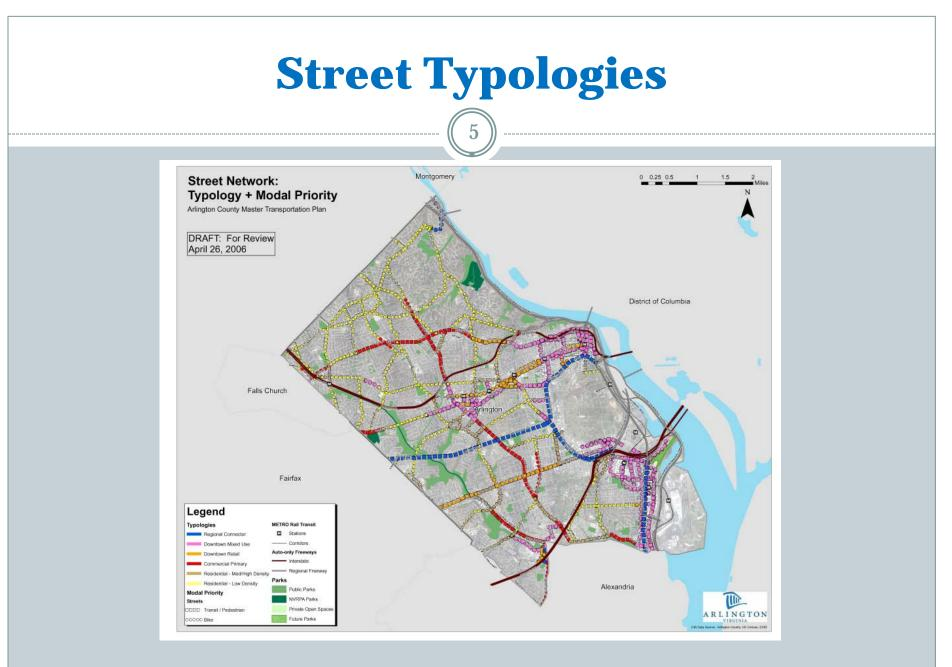
- Complete rewrite of the County's Master Transportation Plan (MTP) began in 2005 and was completed in 2011
- Adopted in eight parts the first and primary document is the Goals and Policies Summary
- General Policy B. Support the Design and Operation of Complete Streets

Complete Streets Policy

 Design and operate a comprehensive network of Arlington's local and arterial streets to enable safe access by all user groups including pedestrians, bicyclists, transit vehicles and users, and motorists of all ages and abilities, allowing these users to access a full range of daily activities.

Supporting Guidance

- Arlington will work to transform its current roadway network into "Complete Streets".
- Complete streets provide **appropriate facilities to accommodate all** expected transportation users and also to take into account the **scale and character** of the streets' setting.
- Transportation performance measurement will shift from emphasis on the traditional vehicle "Level of Service" to an emphasis on multimodal "Quality of Service".

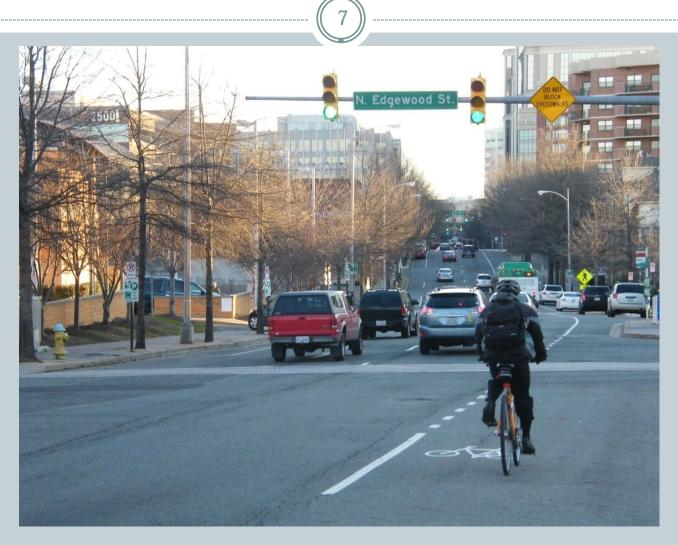


3/21/2012

Design Guidance

- Travel Lanes
- Bicycle Facilities
- Sidewalks
- Medians & Landscaping
- Transit Service
- Parking
- Driveway Access
- Target Speed

Clarendon Boulevard



Fairfax Drive



Crystal Drive

9

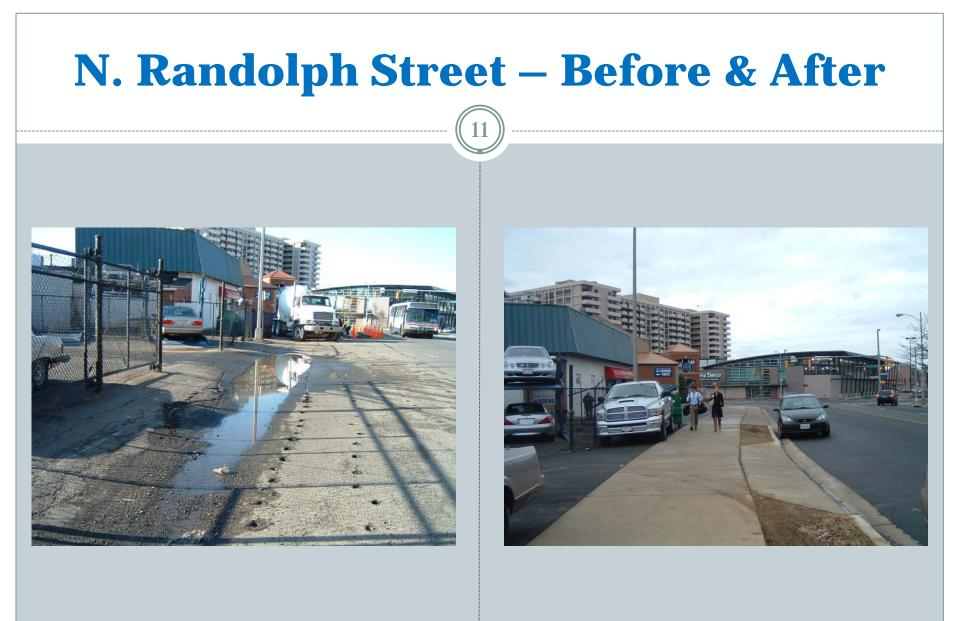






N. George Mason Drive





Four Mile Run Drive – Before & After

12







Walter Reed Drive – Before & After 13

